

ORANGE COUNTY CALIFORNIA GENEALOGICAL SOCIETY



1 Page 2

(1). Rayphotz or Maple Grove

(6) Massey or Dunn

(2) Whiteneck

21

(7) Null

(3) Indian Cemetery

(8) Conner

(4) Battlefield

AND DESCRIPTION OF THE OWNER OWNER OWNER OF THE OWNER OWNER

(5) Prickett

1

Maple Gro e/Overman/Baypholtz Cemetery

This cemetery is directly north of the town of Sweetser. The stone with the earliest date is that of Francis Hume who died Nov.9, 1833, age 5 months. The land on which this cemetery is located was entered sometime during the Presidency of Andrew Jackson by Isaac Raypholtz. The original grant is in the possession of Mr. Milton E. Overman who now owns the farm. The deed for a half acre of ground was made to the Commisssioners of Grant County by William Raypholtz and his wife Eliza the 16th day of Aug.A.D. 1873 and was recorded the 2nd day of Sept. 1873 by A.M. Baldwin, recorder. The deed is recorded in Deed Bk. 11 and states that this ground is to be used for "a burial ground of the citizens of said Grant County. The cemetery is now five acres in size and is owned by a company of stockholders. Two Revolutionary Soldiers lie in this plot of ground, James Campbell and William Grimes. These fraves have had cement covers placed over them by the General Francis Marion Chapter, Daughters of the american Revolution. Soldier markers designate their last resting place. A school building south of this cemetery was called the Grimes School house in honor of William Grimes. This building still stands but is no longer used for school purpose.

The above was written by the DAR in the 1940's, The following was written by Sheila Watson.

In Oct. 1994 I read this cemetery. Many stones were missing, but later I found several stacked in the back of the cemetery. They had been broken and piled in a neat stack behind the sign that reads Maple Grove Cemetery. Francis Hume was one of these stones, it was in very good condition, only broken off at the base. The date on this stone was Mar. 9, 1883 not 1833 as previously recorded. There are many older stones than this one in this cemetery. The oldest I found was that of Mary Rhoads wife of James Rhoads, died Mar. 7, 1849 aged 259.9m.5d. This cemetery is still in use today. The last lot was sold in 1993, according to the township trustee. After William and Eliza Raypholtz first gave the original 1/2 acre for a burying fround, the Overman's also gave land for additions to this cemetery. Two of the transactions I was given werre Nathan H. and Mary Ann Overman gave land on 14 Dec. 1895, and Milton and Florence Overman on 4 Dec. 1933. This cemetery was then in the hands of the Maple Grove Cemetery Association. Since that time the cemetery has been handed over to the township trustee for its care. This cemetery is located in Section 29 Township 25 Range 7 E.of Grant County.

Whiteneck Cemetery

The Whiteneck Cemetery is in Pleasant Township section 7, four miles north of Sweetser and one mile west of Jalapa. Located on two small hills which jut out into the low land of Cart Creek, this forgotten and forsaken place has one of the most beautiful situations in all of Grant county. It is in the beautiful Indian country within sight of the Battle Ground near Jalapa. Pioneer families from both Richland and Pleasant Township are buried here. Because of the difficulty in reaching the ground its use has been discountinued for many years. Old fashion roses, lilies and a carpet of myrtle struggle with the weeds briers and shrubs for possession. A complete abstract of the place was impossible because of the danger from snakes, insects and deep holes made by sinking graves and groundhogs.

Mrs. Seltha Dawson now past 80 yrs. old writes to me as follows "John Whiteneck bought this farm for his son John Samuel. The Whiteneck child was the daughter of John and Lucy Kingery Whiteneck. Sarah died Sept 24,1852 aged 2y.& 6m. Catherine Whiteneck-Mattox was born in Va. in 1796 and died in Grant Co. in 1867 aged 70 yrs. She was buried in the White neck Cemetery. She was the sister of John Whiteneck."

The Grant Co. Atlas of 1877 says "Mary E. Potter was the first white child born in Richland Twp. Her parents were William and Sallie Potter." We find that Sarah the wife of William Potter and two of their children are buried here. This Atlas also states "The first death (Richland Township) was Rebecca Freeze in 1842 and she was buried in the Whiteneck Cemetery. "Her father was John Freese." The spelling is not the same but it may be presumed that the name fees as copied from the stone is the same family name.

The above was written by the DAR in the 1940's



The following was written by Sheila Watson

The DAR listed 68 people. So far I have not found 25 of these 68. Although I did add 23 more people to the list that they had not found in the 1940's. I spoke to the present owner of the land this cemetery is on. in May of 1995. He mentioned that his deed and abstract shows this cemetery. He told me previous owners had pigs fenced in this cemetery, and later cattle was pastured there. This must have occurred between the time the DAR read this cemetery and now. Very little can be seen therre today. He also told me a few years ago, a man made several trips back to this cemetery trying to recover the stones that have been rooted up and trampled into the ground. This is evidenced by neat stacks of a few stones leaning against trees here and there.

I made two attempts to read this cemetery, hoping I could find more of what had been tere in the past, but to no avail. It has been destroyed too long for 2 people (my husband and myself) to go in there and unearth the secrets of this sacred ground.

Access may be obtained by asking at the first farmhouse (trailer in the rear of this farmhouse) at 5055 N.500 W. There is a drive leading back to the cemetery. In good weather you can drive all the way. It is about 1/4 of a mile back on the west side of cart Creek.

Indian Cemetery

"In the early day each Indian tribe observed its own particular burial customs. Burial underground seemed to be foreign to their thinking. When they finally adopted this custom they dug shallow graves. In these they placed a warrior's favorite blankets, war accouterments and weapos. Having killed his dog or best pony it was placed upon the grave. A squaw was given cloth or other things she would appreciate in the spirit world. When TawaTaw's wife died her daughters bought a bolt of silk cloth which, with her jewelry was buried with her." From Cora Straughn's Lest We Forget

Baptist records say that Rev. Isaac McCoy sent by the baptist foreign Missionary Society to Fort Wayne in 1829 probably reached the banks of the Mississinewa. Old records show that on June 1, 1861 Union Church was reorganized. The entry reads as follows; Consistent members of a regular Baptist Church of our Lord Jeses Christ situated on the Indian Reserve in County of Grant andState of Indiana, Union Church was reorganized June the 1,1861. The number of "consistent members" was twenty three all marked "native" except seven and two of these, Joseph Havens and P.L. Carter werre marked as having died in the army.

"In the rear of the church and on the north end of the tract belonging to it is a graveyard in which only Indians are buried. This plot is a portion of what was once a large reservation granted by the United States Government to the Miami tribe of Indians. Its proximity to the battle field of the Mississinewa will in time insure it the proper recognitional history." Whitson's History pp.626-627

Louise Miller Winters was an adopted daughter of Chief Meshingomesia. Her mother was murdered by a jealous Indian. Because the old chief had two sons and no daughters he wanted this motherless baby for his own. He adopted her and was true to his promise until she married Joseph Winters. Their little child was the first person buried in this burial ground called "The Indian Cemetery." The last Chief of the proud Miami Tribe is also here with his wife and their family. "Lest We Forget"

An Indian cemetery-another mark of the white influence on the life of a fine race. Each Indian tribe had its own custom for disposing of thier dead. This cemetery is not in accordance with the practices of the the Miami Tribe, but is the result of the Christian influence. The Chief with his three wives belonged to the Baptist church. The building is almost a wreck made so by long disuse, vandals and the elements. It stands on a hill overlooking a beautiful and fertile valley sloping down to the Mississinew River. It also permits a view of the site of the Battle Field where in 1812 the American forces put the Indians to rout. To the rear of the little Church is the Cemetery. Some pine trees keep vigil over the resting places of the once powerful tribe of the Miamis. A tangle of myrtle, roses and other old fashioned flowers vie for supremacy but are fast being overcome by the weeds and underbrush permitted by long neglect. The names are Anglicized to a degree. The varied spelling is probably due to the whims of the one who did the carving in the stones.

CODE DE LA LA LA

The above was written by the dAR in the 1940's

The Following is written by Sheila Watson

I read this cemetery in October of 1994, The flowers and roses no longer exist in this place. The weeds and underbrush are gone now, too. The cemetery is well cared for by a custodian. The gate is kept locked to keep vandals out, except during the time of the Re-enactment of the Battle of 1812. Then thousands of people visit this cemetery.

In the past many times this cemetery was the victim of vandalism. Many of the stones are gone or broken. At some time in the past much repair work has been done. The pieces have been put back together and lined up in rows. They are probably not where they were originally set. They have done a nice job in fixing and keeping this cemetery in good shape.

The following is from the Combination Atlas Map of Grant Co. In. pub. in 1877 by Kingman Brothers. "Me-shin-go-me-sia was born near the mouth of Me-to-cin-yah Creek, Wabash Co., about the year 1782. He was married about the year 1815, to Tac-ka-quah, daughter of So-a-nah-ke-kah. On the death of Me-to-cin-yah, Me-shin-go-me-sia became chief. He was the father of two sons, Po-kung-gah and Ataw-ataw, both of whom are now living and are heads of families. Po-kung-gah is the father of six children born as follows: William,Robert,Mary,Jacob,Thomas and Peter. The children of Ataw-ataw are Nelson, Anna, Ellen, Lucy, and John. of these children, William, Robert, Nelson and Anna are married. Robert has two children; Nelson has six and Anna, who married James M. Prickett, a white man, has two. These children all have Indian names, but aarre known by the English as given above."

Prickett Cemetery

Located on the Francis Slocum Trail a few miles north-west of Marion, this old cemetery is pastured by the present owner of the land. Many markers are broken and the inscriptions cannot be deciphered. This cemetery was a part of the Indian land and overlooks the beautiful and fertile valley now owned by the Matter estate. Joaquin Miller spent his boyhood near here and some of his relatives and pioneer friends lie in this forsaken spot.

The above was written by the DAR in the early 1940's

The following is by Sheila Watson, I worked in this cemetery July of 1994. What I found was a totally different picture than what the DAR reported in the 1940's The cemetery is now fenced in. To the west is a stockyard full of cattle. At least now they can't destroy any more of this lovely little cemetery. It sits on a hill surounded by a field on the north, and what is left of a swamp on the east. The frances Slocum trail runs beside it on the south. I can only guess at what has happened here. It appears that after the DAR read the cemetery someone or a group of people fenced it in, reset the stones, and cleaned it up. Many of the stones are set in cement, the kind that is very rocky, and falls apart easily.

On the second trip to the cemetery, it was apparent that many stones that the dAR listed, were now gone. Just as we were about to leave, my husband was checking out a brush pile along the fence. Under this brush pile were aobut 30 stones, headstones and foot stones. All the headstones were broken, and just thrown in a pile in the back. Brush was piled on top of them, so as to hardly know they were there. We cleared as much brush as possible and dug out the stones that werre there. All of these pieces are now resting against or beside a tree that was probably not there when these people were being buried here. This cleared up a lot of the the misssing stones, but not all of them.

ORANGE COUNTY CALIFORNIA GENEALOGICAL SOCIETY This cemetery was a toatal read. The DAR recorded 77 people. I found 90 people, 92 if you count 2 footstones that I didn't find headstones for. I also added 2 Prickett graves, taken from an older reading and combined family records of this cemetery. I did not locate thes 2 graves. This cemetery is located in the north west corner of Section 23 of Pleasant Township 25 N.R.7 E., on the original part of the Frances Slocum Trail. This trail used to be, many years ago, the only way from Marion to Peru.

This poem was found on a piece of stone under the brush pile. No other information was on it.

"A light from the household is gone, The voice we loved is stilled, A place is vacant in our heart(s) That never can be filled"

Massey/Dunn Cemetery

The Massey or Dunn Cemetery is located a mile northwest of marion and probably a quarter mile off the Wabash Pike. It is over run by briars and only a few stones can be deciphered. a number of bodies were disintered and placed in other cemeteries where better care could be insured. The earliest date is September 3, 1839. The names are here given in alphabetical order since family lots were unknown in Indiana at this early period. The maarker of any note is one recently erected by Miss Emily Goldthwaite in memory of her great-grand mother Martha Taylor Rose. (written by the DAR in the 1940's)

I visited this cemetery in June of 1994. Let me say herre I have never seen so many Mosquitoes, ants and spiders in any other cemetery I have ever been in. I believe I had more mosquito bites than I had skin. I suppose the reason for there being so many mosquitoes, is the cemetery is completely surrounded by woods, and I believe there may be a swampy area nearby.

The cemetery sits on a slight hill, with steps leading up to it. It is rectangular in shape, and there appears to be a diagonal road cut across the middle of this cemetery, probably a buggy path, to bring in the funeral procession. I could not locate any stone that read the early date of 1839. But this does not mean they did not exist. At the entrance of this cemetery are two stones, totally obliterated of any information. They are, in all probability, the two people I did not locate. The DAR listed 21 people in the 1940's. I listed 39 people. Of these 39 people, 18 were infants, almost half of the total number of people. The pioneer life was awfully hard on the babies. One can only imagine what life may have been back then, when all of this land was wooded and swampy.

This cemetery is mowed now. The briars and small trees, that once were allowed to grow rampant in most of these abandoned cemeteries, are cut down now. When you enter this cemetery it is like leaving the busy world behind. It is a very pretty little place. Here and there you can still see some of the flowers that ussed to bloom here profusely. Now the mower keeps them in check. (this was written by Sheila Watson)

Null Cemetery

Some say this is not the Null Cemetery while others are just as positive that the name is correct. Be that as it may it is another of the rapidly disappearing family burying grounds of the early day. Located a mile or more north west of Marion on the Wabash Pike, a few rods to the west on the Lawson farm. The roadway is several feet lower and one would lettle suspect that another of God's Acres lay above, surrounded by trees and shrubs. Many graves are in this plot but few stones can be seen. (The above was wretten by the DAR in the 1940's)

Written by Sheila Watson, This cemetery is located on the Lawson Road, just west of Indiana State Rd. 15, in Pleasant Township 25 N.R.7E. in the N.E 1/4 of the S.W. 1/4 of Section 25. You leave Marion on Ind. 15, go to the Lawson Road, turn left on Lawson, proceed about 1/4 of a mile west you will see a drive heading back south. Just west of the drive is a bluff or knoll rather high above the road. This is the Null Cemetery. I have been to this spot a couple of times without finding it. It is not very obvious. I only found

one gravestone here. I believe at one time there probably were many stones on this knoll. The DAR - 50 years ago-only found four graves. I spoke to the owner of this plot of ground. He gave me the impression he didn't know the cemetery was there. I persuaded him to get his abstract out, and the whole top of this hill is designated as a cemetery. He promised to look into, getting it cleaned up and designated as a cemetery.

Cain, Mary E. wife of J.A. Cain died Jan 6,1872 aged 27y.11m.9d. Harmon. Mary C. wife of J.N. Harmon died Nov 10, 1861 aged 33y.9m.18d. Lamar, Henrietta, dau of T.J. Lamar died July 31, 1851, aged 1y.1m.13d. Lewis, Joseph K. so on J. & B. Lewis died March 12, 1851 aged 11y.6m.25d. (note, this is the ony stone I located in this cemetery.)

Conner Cemetery

This small burial plot is on the hillside to the west of where david Conner built a grist mill on the Mississinewa River. He is said to have been the first white man to have come into Grant County except the soldiers or French explorers and traders. A thick native stone wall about four feet high surrounds this plot. The slab erected first at the Conner Grave is eroding and has been replaced by one of modern design. The above was written by the dAR in the 1940's

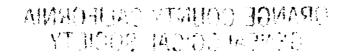
The following was written by Sheila Watson, Recently there was an article written in the papter about the Conner Cemetery. I am including information from this article as well as what I found when I visited the site in June of 1994. This cemetery is now located in a subdivision called Avondale. Located in the S.W. I/4 of the N.E. 1/4 of Section 24 in Pleasant Twp. 25 R.7 E. The street address is 1515 N. Michael Drive. The cemetery is located in the rear of this residence. The stone wall is gone now , as well as the original stones that marked the graves. One could only guess now exactly whre they were. One stone marks the graves of four people who are buried here. The newspaper article says there are six people, all members of the Connor family, but only four names are on the stone.

"David Connor was the first white man in Grant County. He built a small house in this area and had jConner's Trading Post along the river, where he traded with the Indidans. He'd take the furs to Fort Wayne. The big legend is that he never gave any of his money away. He's said to have taken it and buried it somewhere." "People would come out and dig for the money, but it apparently was never found. In addition to his trading post, Conner also built a grain mill along the Mississinew River aobut three miles northwest of where he is buried. He took a heavily forested area and built a dam out of stone and earth." This second mill would have been the one close to the area of the Mississinewa Battlefield. This also has been changed so much as to hardly be able to recognize it as a mill site. There was a bridge here that went across the river into Jalapa. these pioneers were remarkable people. Not many people could stand the hardships, toll, and disease these people went through.

Conner,

David, Aug.9,1771-Aug.9,1844 David, son of J. & M. Conner, Nov. 18,1848 - Nov.19, 1848 (note, thewse two are on the east face of the stone.) Jeptha, Sep.20,1826 - Aug. 6,1900 Margaret E. wife of J. Conner, Mar.18, 1829 - June 15, 1899

Sheila D. Watson is the host for Grant County's Gen Web page. She does a wonderful job, of all the county web pages I have visited I believe that Grant County's is the best. She and her husband have read most of the cemeteries in Grant County, she has posted all of these on the Gen Web pages. She has also put copies in the Marion Library. If you do not have access to the internet, and would like a look up, the library would be glad to help you, or you can contac me. Jackie. 827 E.N. "F" St. GAs City,In.46933 You can get to Grant County's web page through the USGenNet.Org



OCCGS REFERENCE ONLY

PLEASANT TOWNSHIP IN HISTORY HISTORY OF GRANT COUNTY, BY J.O.SPURGEON

Dec. 18, 1912, was the centennial anniversary of the Battle of the Mississinew, and the Grant County Historical Society erected a century milestone along the highway of progress by holding a meeting. It had been planned that Pleasant--the historic township--should end the series of township papers considered before the society, although the historian claims so many "first" for his township that it is clearly a case of the forst being last. One houndred years from the day the battle was raging there was a quiet "camp fire" in the Marion Library, and Mr. Spurgeon's paper follows:

The name, Pleasant twp. carries us back in time more than four-score years. what is now Grant co. was formerly a part of Knox county, and later of delaware county, but was organized into a separate county in 1831, with but two townships' Pleasant, embracing the present townships of Van Buren, Washington, Pleassant, Richland, the north half of Sims, Franklin and Monroe, and all of Center excepting the south six sections. The other part of the county was named Union township, but that name has long since been dropped, and so Pleasant is the oldest township in the county. In 1834 a change was made, leaving Pleassant with what is now Van buren, Washington, Pleasant, and Richland townships, In 1836 another change was made, taking from Pleasant the two congressional townships on the east. In 1845 Richland twp. was organized by taking from Pleassant a territory six miles north and south by five miles east and west. In the general reorganization of the county into townships, in 1855, Pleasant township gained a one mile strip from Richland township on the east, and lost to washington township that part of sections 24 and 25 lying east of the Mississinewa river. This change from Pleasant to Washington was made for the convience of the voters east of the river, as the township elections were then held in the spring of the year, when the river was usually high, and sometimes impassable, since there were no bridges at that date.

This township is crossed from southeast to northwest by the Mississinewa, sometimes calle the "Beautiful River," and this, together with Pipe Creek, Cart Creek, Badger Creek, Curtis Creeek, Metocina Creek, and some other smaller streams make the township so varied in features as to provide a home for all classes of people. The river in its course across the township has in general a narrow cnannel, more so than in any other other part of the county, and in this township are the highest river banks. The northeastern part of the township is generally varied in surface, affording excellent opportunities for farming, grazing and stock raising. In a few localities cultivation is hindered somewhat by boulders, deposited in the glacial period. The southwestern part of the township has a rich soil and yields abundant carops. The western part of the township remained almost an unbroken wilderness until as late as 1845. About two-thirds of the township lies west of the "old bounddary line," and so was a part of the "Indian Reserve."


The first inhabitants of this twonship of whom we have any authentic history were the Miami Indians. In 1828 Samuel McClure built a mill in section 24, the second mill in the county. In 1838 a man by the name of Baker was drowned by the wreck of a raft, and on Sunday, May 12, 1844, David Hamaker was drowned here, the mill at the time being owned by a Mr. dalrymple. In 1845 a boat in attempting to pass the McClure dam. was completely wrecked, and further traffic by this method was abandoned. County records tell us that in 1823 a man by the name of Gilbert established a trading post near what is now Sutton's Ford. His business was trading, and he made no attempt at improvement of any kind. On the 19th day of Oct. 1825, David jConner purchased the store of Gilbert, and entered the west half of the northeast quarter of section 24. Mr. Conner died in 1844, and lies buried in the field just a short distance west of where his store stood. The original tombstone has been replaced by a monument containg the following inscription: David Conner, Aug.8,1771-Aug.9,1844.

A Mrs. Harter, the youngest child of David Conner, is at pressent a resident of the town of Sweetser. The Conner farm now belongs to David Cretsinger.

On the 19th of October, 1825, Martin Boots bought one hundred and eight acres in the southeast quarter of section 24. The next year Henry Renbarger bought the east fraction of section 24, and shortly after three brothers. Jeremiah. Jeptha and Platt Sutton came and settled just north of the river, at the ford which now bears their family name. David Conner early built a mill, now known as the Barley mill, which was burned down by incediaries in Dec. 1836, but was rebuilt the next season. George Walker was found guklty of arson in burning the mill, and received a six-year sentence at the may term of court. 1837. Samuel Bigger was judge; Samuel W. Parker, prosecutor; James Rariden, defense.

The following is a list of some fo the early landowners: Margaret Housden, Juliet Ann Hummel, Henry Hummel, James Prickett, Benjamin Prickett, Ed Fox, robert Hurley, Zadok Prickett, Jacob





FAIRMOUNT TOWNSHIP CEMETERIES

Back Creek Cemetery

Back Creek Cemetery has been used since 1830, when Exum Newby's wife was buried there. A total of over 2400 have been made in this plat. Burials were made in no special order and for many years markers of any kind were not used. Several hundred quarry stones were placed at the head of graves at the direction of the Northern Quarterly Meeting of Friends according to Whitson's History of Grant Co.,Pg.580. The stones used in recent years are very modest and many of the inscriptions cannot be deciphered. Only an occasional interment is made here in these later days. Among the number resting here are many who had a great deal to do with the erly life of the county, the Baldwin.Harvey.Newby,Hill. Davis and Broderick families are all represented. The cemetery is located near a church house by the same name according to a custom of pioneer days.

Two miles north of Fairmount the Society of Friends built their first Meeting house in 1831. The first sermon was preached by Nathan Morris. the church and Cemetery were given the name of the creek which flows just west of them on its journey to meet the Mississinewa. (This is what the DAR wrote in the 1940's)

Weston Cemetery

This cemetery is located in Fairmount Township, section # 26, Range 8 E. T.23. The Jesse Holloway farm was the southwest 1/2 of the southwest 1/4 of Section #26. In the 1990 Plat book there is still a G.Holloway on part of this land, but aat this time I am unable to determine exactly where this monument is. (Written by Sheila Watson)

Fairmount News, 29, Oct. 1932, page 4.

"Fairmount, Oct. 19, One hundred years ago, John Weston, one of the first settlers of fairmount twp. built a cabin on what is now the Jesse Holloway farm, two miles east of this city, to which he brought his wife and children. One year later, walking in the woods near the cabin with a woman companion. Mrs. Weston saw what appeared to be a bright light in the sky. She interpreted this as an omen, foretelling her own death within a short time, and told her companion that whe wanted to be buried on top of a ridge, constituting the only high ground in that vincinity, and even went so far as to designate the exact spot for her grave. In just a day to the year Mrs. Weston died and was buried on the ridge on the eastern border of what is now known as the "Prairie" The casket which consisted of a large log split with the center chopped out sufficiently to contain the body. A vault was constructed in the ground, to which the log casket was consigned and across the top of this vault, handhewn clapboards were placed to provide the lif of the crude rough log.

Yesterday W.J. Lewis, David G. Lewis, of this city and J.a. Lewis, living east of town, went to the lonely grave on the Holloway farm, erecting a marker, suitably, to the memory of their great aunt, who for yers has slept above what at one time was the farm of Lake Galatia, several miles northeast. All of the above historical facts came from these men through family tradition, and the erection of the marker for Mrs. Weston is a culmination of a plan which they had in mind for some time. The marker, constructed of cement, is a sturdy design and so ereted that it is expected to remain in place. It is said that nearby in after years, some six or seven other bodies of pioneers were interred near Mrs. Weston, but all trace of them have been lost in the intervening years.

The monument was erected 16, October, 1932. Mrs. Nellie Weston was the wife John Weston, and she was a sister to David Lewis, Jr.

Union Chapel Cemetery

A United Brethren Church known as Union Chapel was built on the Solomon Thomas farm. This is three miles south-east of Fairmount and on land which is now (1944) owned by David L Payne. Mr. Thomas laid out the grave-yard which comprises about a half acre and donated it to the Union Chapel Church. The church building was erected in 1843 or 44. Many of the pioneers of that section of the county



ORANGE COUNTY CALIFORNIA GENEALOGICAL SOCIETY

FAIRMOUNT TOWNSHIP

ų

GRANT COUNTY HISTORY

Probably, the first death known was a child of Charles Baldwin, The first person buried in Back Creek grave yard about 1832 was the wife Exum Newby. The next was Mary, infant daughter of John and Mary Smith, Aug. 1, 1833.

On March 11, 1829, the wife of Robert Mccormick gave birth to Julia McMormick, who was the first white child born in the township.

Fairmount twp. stands among the foremost townships of the county. She has many faine farms in a high state of cultivation, with substantial dwellings, that speak in a very creditable manner of ther owners. There are in the township at present seven churches, three of which ae Quaker, two Wesleyan Methodists, one Methodist Episcopal and one United Brethren. Eight school houses, six hundred and ninety eight enrolled school children, including the corporation of Fairmount, with population of one thousand seven hundred and seventy-five.

Fairmount is the only village in Fairmount twp. Through it passes the C.W. & M.R.R., affording splendid advantages for transportation. The town was laid out Dec.28,1850 by David Stanfield. at first, only four blocks were laid out, but six additions have since been made, five by Jonathan Baldwin and one by David Stanfield.

Joseph w. Baldwin was its first settler, as well as its first dry goods merchant. James Cammach was next, who built the first sawmill .

Its business houses at present are about as follows: Dry goods. boots and shoes, hardware, etc, William Osburn; stove and tin shop, a.B.Bryan; grocery, D.Thomas; dry goods and groceries, Robert Bogue & Co.; dry goods and notions, Nathan Johnson; Nathan Johnson; Tailor, John Lilibridge; grocery, John Bussing; boot and shoe shop, Thos.Baldwin; marble shop,B.S.Payne; shoe shop, __Elliott; Hotel, ____Fleming, Proprietor; drug store, Dr.Wright; Hardware,dry goods,boots and shoes, J.P. Winslow: millinery, Mrs. Hollingsworth: Beef shop: shoe shop, ____Hasty; restaurant, Stewart & Co.; grocery, Frank Norton: silversmith, A.P. Harvey; harness and saddlery, David Nottingham; cooper shop, ____Winslow; grist-mill, J.N. Wheeler & Co.; grist-mill, Wilson,Dove & Co.,: saw-mill, Winslow & Co.; Planing-mill, Lindley & Co.; woolen-mill, Fields & Co.; warehouse, Winslow & Bales; stave factory, C.A.Woods & son; 2 blacksmith shops; 2 wagon shops and a post office.

Back Creek

Grant County History

This creek was named by Joseph Winslow, after the name of the creek where he lived in North Carolina, Randolph County. It enters the township in Section 6, Twp.22, Range 8, and has a generally northerly course, bearing a little east, and enters the township of Mill a little west of the half-mile corner on the north side of Section 17, Twp.23, range 8. The upper portion of this stream was very flat and rather marshy, and was cut wider and deeper about the year 1856, being the first work of any extent done in the county, and it is worthy of note that it was done by private enterprise, with process of law. It far exceeded expectation as to its benefits to lands and the public genrally. It was a series of beaver ponds and when a channel was opened it was rather astonishing to see bits of timber with the marks of the teeth of thesse animals in them, and shells of different kinds, and in particular those of the muscle, of large size, which indicated that when these creatures were here that permanent water was held by their dams. Draniage has enabled the farmer to raisse grain and grass on thesse lands where cattle "mired" in the first settling along the creek. The higher lands and those farther down were first choice for farming and were settled first. mostly by a number of friends from North Carolina, but others soon came, and at an early day the settlement on Back Creek was quite dense for a new county.

are buried in this cemetery but there is only one stone to bear evidence of the fact. The inscription reads: Alvah, son of elijah and Rachel Herold, died May 25,1844 age two yrs. 8mo.25d. Others who are known to have been interrred in this cemetery are: anna Brewer, wife of Aaron Brewer, Martha Creek (daughters of Solomon Thomas), James Montgomery, Esaiah Edgerton, Thomas Edgerton, William Edgerton and Harmon Lytle.

This plot is covered with a tangle of shrubs, vines and briers. Several large native trees and some pines keep mute vigil over the pioneer dead. The church house which was erected north of this cemetery has long since been gone.

Referring to Grant County Marriage Records - 1832 -1854 - we find that Martha Thomas marrried Isaac Creek June 30,1842. In 1849 he married Martha Moor. Our conclusion is that he first wife died sometime between June 1842 and Dec.27,1849. Feb.1,1849, license was granted to Aaron brewer to marry Anna Thomas, James Lytle was given license to marry Nancy Wilson, Aug.26,1843.

whitson's history says that the second husband of Hannah Thomas Montgomery was Jehu Moore, but the marriage records show that on Nov. 12, 1846, John Moore was granted a license to marry Hannah Montgomery. (This was written by the DAR in the 1940's)

The following was written by Sheila Watson: This cemetery is located on what was the Indianapolis to Fort Wayne Road, established in 1823. Much of this road has long been gone. but there are still portions of it, improved for transportation, left in our county in 1995. The 1860 plat map shows a very small section of this road passed through Sec.# 4 in the extreme N.W. corner, cutting off perhaps 20 acres more or less. Today (1995) you will find the cemetery on county road 1100 s. just a few rods west of 200 E., on the John Vetor farm. He tells me he grew up in this area, and when a young boy there were a few stones left at this sight. Although there is nothing there how, he still leaves it alone when he farms the fields surrounding this cemetery. When you go down his road and look south-west of his home, there is a small patch of gound right down his fence row that is not plowed up and that is the sight of what was the Union Cemetery. The graveyard was just south of the church. Not much can be seen at this sight today. The roads have almost all been moved prior to 1912 to the section lines, leaving hardly any remments of the past left. The church ws ereted in 1839, by Solomon thomas, and deeded to the United Brethern in Christ on 1 October, 1843 "for the consideration of free god will and esteem and confidence that I have in the Church United Bretheren and Christ." Charter members were Solomon thomas and his wife, Isaac Anderson and wife, Carter Hasting and wife, wm. Hall and wife, John Buller and wife, and John Smith and wife. Mr. vetor tell me they had intentions of having a town at this sight at one time. There were several small businesses in this area, a store and a blacksmith shop, to name just a few before the turn of the century. When they abandoned the fort Wayne to Indianapolis road it destroyed all possibilities of ever having a town there.

McCormick/Fankboner Cemetery

Robert McCormick settled at the junction of the old Fort Wayne, Indianapolis and Muncie Town Trail in 1826. He built a large cabin which ws known far and wide as McCormick's Tavern. He also handled the mail and the Post office was called Greenberry. On a beautiful, wooded knoll southwest of his home he found evidences of an Indian encampment and the grave of an Indian. Here on this knoll in 1830 the baby of Thomas and Mary Coleman was buried. Later, in 1836 Robert McCormick was buried.

This place is protected by a wire fnece and is reasonably free of weeds and briers. burials have been made within the past ten years but it is not generally used.

In this cemetery lie William and Celia Payne who were the parents of Capt. David L.Payne. Capt. Payne was the moving factor in having the Territory of Oklahoma opened to the public for white settlement. Celia Payne was a daughter of David Lewis who came to Grant County in Nov. of 1834.

Jane McCormick the daughter of Robert and ann McCormick was born in 1829. She married William Roush in March 1841. Their daughter Mary C. married Joel Duling in 1868. Catherine, the daughter of Robert and Ann McCormick married Joseph Jones Nov.26,1839. Catherine and Joseph are burid in Bethel Cemetery. (Written by the DAR in the 1940's)

ORANGE COUNTY CALIFORNIA GENEALOGICAL SOCIETY

Ģ.

FAIRMOUNT TOWNSHIP CEMETERIES

Ţ

(The following was written by Sheila Watson) Robert McCormick came to the Mississinew River site in 1826, and entered land on the 15, Aug. 1829. His delay in entering (purchasing) the land is that there were few people in the area that was to become Grant County and therefore a contest for land was highly unlikely. He came from Fayette Co., Ind. (Connersville being the county seat) He established McCormicks Tavern near the crossing of the state road and the Muncie Pike.

I visisted the Mccormick Cemetery, also known as the fankboner Graveyrd, in May of 1997. It is located in the S.#.1/4 of the N.E. 1/4 of Sec.14,twp.23 N. Range 8 E. The road address is 7136 Wheeling Pike, Jonesboro, Indiana. It is about 1/4 of a mile back from the road and access can only be gained by asking at his residence and walking back. Behind this home is a very deep ravine and a creek which flows into the Mississinew River about a 1/2 mile north of the Wheeling Pike. This creek seems to originate on this property and appears to be spring-fed. Just south of the creek is an old logging road, but back in the early days of this area the road could have been the main buggy road to this cemetery. At the top of the hill is the main gate into the cemetery.

The oldest marked grave that I found was that of Nancy, dau. of Thomas and Mary Coleman. She died Sept.6,1830 a the tender age of 1y.2m.22d. She is listed on the same stone with 2 of her siblings. the most recent marked burial was that of Merrell Steelman, son of Samuel and blanche steelman, 1907-1923

Park Cemetery

The Fairmount Park Cemetery Association was formed April 6, 1889 and the first ground was owned April 11,1889. It was bought from Ruth Elliott and James N. Elliott. A sinking fund was created and is maintained by the sale of lots and by gifts. This fund maintains and protects this 75 or 80 acres as a suitable gound for the burial of the dead. There are at this time over 3500 persons buried here.

The above information was taken from the abstact of this land. The records are kept by Mrs. Tony Payne for the association. They contain information asked for at the time of burial and are not copied from the stones. The information is correct in all particulars. (This was written by the DAR in the 1940's)

(The following was written Sheila Watson)

This is Dec. 1994, and the amount of graves at this cemetery has more than doubled since then. I have decided to copy this cemetery as it is, just in case I don't get the chance to read it. the mimeograph copies of the work of the DAR are in such bad conditon, much of the reading has to be looked at through a magnifying glass. This is no fault of the DAR, what they had to use in the 1940's was state of the art back then. Mimeograph copies were usually blue ink and whn copies are made of this work much of the print is lost. I can remember as a child, making copies with a mimeograph machine. Then the teachers would make the entire class go over the sheets and fill in what would be missing or illegible at the time. With our new computers, and state of art copiers now, we are able to get much better work. And hopefully 50 years from now people won't be struggling to read what we have done. I have corrected any typo's, I found, and anything I was not sure of, I went to the gemetery and checked for a stone. In most cases what is recorded in the records of a cemetery is the burial dates and not the actual date of death. This one reads as the actual date of death, but beware, it is always better to check out the death record or the actual stone to make sure.

What has been recorded here is burials up to and including the year 1900. Many of these people are recorded as having died before this cemetery was established in 1889. We must assume that they were moved in from other cemeteries after the Park was established. If the record shows the place of birth I put it in. But keep in mind most gravestones do not tell the place of birth.

Selby Cemetery

This cemetery is located in Fairmount township Section # 22. The 1860 plat maps of Fairmount Township show Selby's owning much of this section then. The 1990 Plat Maps show they still do 135 years later. It is believed 3 children of the Selbys are buried in this cemetery, which for many years was

FAIRMOUNT TOWNSHIP CEMETERIES

only marked by field stones. Recently the Selby family erected a single monument and enclosed the area by a chain link fence. the area is about 8 feet square and has no entrance.

This cemetery is located on the west side of an improved public road which is a portion of the old Indianapolis to Fort Wayne road established in 1823. the road no longer goes all the way through the section and runs northeast from south west. I hope to later find out a little more about this forgotten graveyard. (Written by Sheila Watson)

Bethel Cemetery

"The old Coleman homestead of pioneer days is now the home of Mr. & Mrs. Dan Payne. It is on the Muncie Pike, 3 miles south-east of Jonesboro. Here lived Daniel & Mary Coleman in those early days. The land for Bethel Cemetery was donated by them. A church was built there by the Methodists in 1835 but has long since been gone. the cemetery is used by members of the older families of the community but burials are becoming less frequent. In this place lies the remains of Isaac Suddeth a slodier of the Revolutionary War and the father of Mrs. Coleman." From The Making of a Township by Edgar Baldwin"

Many other representatives of pioneer families are buried here, Dulings, Johnson, Bates, Baldwin, and many others. (This was written by the dAR in the 1940's)

In the early 1990's this cemetery was located behind a hog barn, but easily accessable. (written by Jackie C. Thomas)

Sheila D. Watson is the host for Grant County's Gen Web page. She does a wonderful job, of all the county web pages I have visited, I believe that Grant County's is the best. She and her husband have read most of the cemeteries in Grant County, she has posted all of these on the Gen Web pages. She has also put copies in the Marion Public Library. If you do not have access to the internet, and would like a look up, the library would be glad to help you, or you can contac me. I also have the readings of a few of the cemeteries that Sheila hasn't gotten to yet, I plan on giving them to her to put on the internet Jackie C. Thomas. 827 E.N. "F" St. Gas City, In. 46933, You can get to Grant County's web page through the USGenNet.Org

Poems for Everybody by Milton Winslow

For Sale

(written on the event of the introduction of gas into Fairmount) My wood is on the market right away they call it gray Its hickory, beech and ash, Not made of limbs and trash; its real dry; Yes, hickory, beech and ash, who wants to buy? My saw-buck and my buck-saw both may go For many years I served them, bending low And now my friends adjure me on the street, To straiten up again, each time we meet But no! Alas! for me it came to late: For neither gas nor rest, could make me straight My wood-box and my shovel will be sold And terms of sale on the day will be told My ash box and poker cannot stay I'll give you them, to take them both away The product of the sale will cover all And turn my wood house to a parlor hall And this bay window which , thank God is ours In Winter's winds we'll decorate with flowers But not a day will be allowed to pass Forgetful of the one who gave us Gas

B

OCCGS REFERENCE ONLY

8

PROPERTY OWNERS IN FAIRMOUNT TWP. IN 1877

1877 GRANT COUNTY ATLAS

Section one: Rob't Glass, Fred Hite, Wm. Hite, Ransom Ice, Esom Leach, T.B. Morgan, J.R. Minton, H.H.Reeder, School # 8

Section two: W.& L. Haynes, S. Bright, L.S. Harrison, R. Harrison, Esom Leach, David Lewis, Fred Mason, S. Thorn, Wm. Payne Heirs, J.P.W., E.S. Wm.Reeder

Section three: J.F. & R.C. Brewer, M.J. & D.E. Eaton, David Lewis, I.M. & J.W. Lewis, Edmund Leach, Nancy Makepiece, John Murphy, P.A. Tribby, Z.C. Osborn, School # 3

Section four: R.Burke, G.W.Davis, E.C.Leach, Easom Leach, Wm. Fear, Jesse Macon, James g. Payne, G.H.Shields, L.Truax, James & J. Underwood, (old cemetery)

Section five: Elias Hiatt, Madison Haynes, James G.Payne, Tho.Payne, G.H.Shields, A.H.& J. Shields, L.A.Shields, Rolland Smith, Lindsay Wilson, J.F. Payne, James & J. Underwood

Section six: Broyles, H.C.Celt, Madison Haynes, C.Haisley, E.L.Neal, Rolland Smith, J.B. ware, J.P. Winslow, Lindsay Wilson, Edward Woolen

Section thirteen: J.J.Heavilin, John Hubert, John Mittank, M.Nose, Sarah Nose, Jacob Wright, S. Wilson, School # 6

Section fourteen: Daniel Coleman (Bethel cem. on Coleman property) A. crabb, J.C. Crabb, S.L.Duling, John Himelick, M.F.Larkin, B.R.Jones, M.Michner, Clarissa McCormick, Thomas D. Winters, E.N.Wilson, James S.Wilson (McCormick Cem. on Wilson Property)

Section fifteen: John W. Bates, S.B.Clark, Hohn Horner, Lewis Moorman, Josiah Winters, Thomas D. Winters.

Section sixteen Adaline Haisley, M.F.Larkin, Thomas W.Newby, Benom Hill, S.C.Wilson, W.R.Pierce, L.G.Price

Section seventeen Adaline Haisley, Albert Haisley, Exum Morris, Lewis fankboner, David Walthall, Wm.R.Pierce, S.C.Wilson

Section eighteen John Carey, C.A.Carey, Thos.Knight, Murphy, Wm.P.Osborn, S.L.Osborn Heirs, Thomas Harvey, F.J.Pierce

Section ninteen Robert Carter, Wm.S.Elliott, P.Henley, Wm.P.Osborn, Nixon Rush Jr. Wm.P.Seale, Jesse R.Wilson, Joseph H.Peacock

Section twenty Robert Carter, Albert Dillon, Allen Dillon, Seth Winslow, J.P.Winslow, Nixon Rush, Samuel Radley


Section twenty-one Moses Davidson, James flanigan, Jabez Heirs, Samuel Radley, Joseph Ratliff, Ithamer Russell, Daniel Whybrew, J.B.Wright

Section twenty-two M.Flannigan, C.Humphrey, H.Moore, Thomas Q.Skillman, S.Smith, Otho Selby, Rebecca Ratliff, Milton Winslow

Section twenty-three J.C.Conner, Christian Beck, Wm.H.Duling, M.B.V.Norton, John Mowery, Moses ratliff Heirs.

ORANGE COUNTY CALIFORNIA GENEALOGICAL SOCIETY

The second second second



Elisha Overman. One of the most interesting and best known families in Grant Co. is the Overman family, several generations of whom have been identified with the grownth and progress of this section of the state, and many of whom have done more than the average citizen toward the upbuilding and ad ancement of their communities.

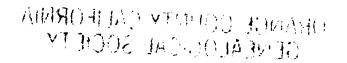
Elisha Overman, whose name introduces this brief family sketch. comes of pennsylvania ancestry. His grandfather, one Elijah Overman, came from that state to ;Ohio in the early days of Clinton county and there he settled upon and improved a farm. He passed the remainder of his life there and when he died he was but little beyound middle life. He left four children. Jesse, Benjamin and two daughters whose names do not appear in this record. All grew to years of maturity, all married and all reared families. All are now deceased. After the death of Elijah Overman, his widow married Amos Davis, and they came to Grant Co. and located in Center twp. There they passed the remainder of their lives on the farm they settled upon. Amos Davis being about seventy-one when he passed away, while his widow survived him a few years. All were members of the Freidns church. Mr. Davis was a Whig and later was a Republican, and was always an excellent citizen in his community. He and his wife had two children. Henry married and lives on a farm in the vicinity of Weetser, in grant Co. and is without issue. Melissa became the wife of Reuben Small and lives in Anthony, Kansas. They have four sons.

Benjamin Overman was born in November, 1814, and died in March, 1906. when a young man he came to Grant Co. and located in Franklin twp. but he had lived for some years prior to that with his mother and step father in Center twp. He was twice married. His first wife was a Miss Burson, who died a few years later in Franklin twp. where he settled soon after his marriage. She left his one daughter. Melissa, who is now married and who lives in North Marion and has two sons. The second wife of Benjamin Overman was Clarissa Marshall. She was born in this county and was here reared, for the most part, and she died in Franklin twp. while she was yet a young woman, death coming to her in 1857. thus was Benjamin Overman widowed a second time in his young life. She was mother of three children. Henry, deceased: Elisha our subject; and Riley deceased.

A third time did Benjamin Overman marry, and the woman of choice was a half sister of his second wife. Her name was Rebecca Marshall. and she too was a GRant Co. girl. She did some few years after the passing of her husband, her death occurring in 1908, when she was about fifty-three years of age. She was the mother of the following children: Elizabeth, who married Albert Brown and lives in Mill twp. they have two children, Della and Birgil. Dora, the wife of Abe Gross. lives in Wabash county; they have three children. Mahala, the wife of George Shaw, lives in Mill twp., and is the mother of seven children.

Elisha Overman is the son of Benjamin and Clarissa (Marshall) Overman, and he was born in Franklin twp., grant County. on May 28.1853. After the death of his young mother in 1857 he lived at the home of his Grandfather Davis, and was educated in the common schools of that period. When he reached young manhood he married in Mill twp. Martha Enterminger, who was born in Mill twp. in 1865 and died at her home in this twp. in 1886. She was the mother of three children. Leland died in infancy. David E. was born on Novemaber 9.1884. He now owns and operates his own farm of 124 acres in section 27. Mill twonship, the place being a well improved and productive one. He is unmarried and lives at home. William died at the age of twelve years.

Mr. Overman was married a second time in White county. In. to Miss Minnie McGinnis, who was born in Carroll Co. on December 29.1869, near Delphi. she is a daughter of Freeman and Hannah (Snethen) McGinnis, natives of Indiana who were engaged in farming in White. Carroll and Cass counties in later years of their lives. Late in life they took up their residence in Gas City, and they died in this place---the father in1906, when he was sixty-two yers of age, and the mother in 1904, at the age of fifty-eight, they were long members of the Christian church, both having been baptized at the same time, but later in life, as a matter of convenience, they united with the Babtist church. They had five children. Willard, a resident of Gas City, is married and has a family: Andrew lives in Gas City, in Gas City, and he also is mar5ried and has six children; Mrs. Overman was their third child: Elijah, a resident of cass county, married and has two daughters; and Mary. who died after her marriage as the result of a gas explosion at the Soldiers' Home on Jan.21..1904. Her husband, Charles O. Beitel, was killed at the same time. The explosion caused a falling of the walls of the place, and both were crushed in their beds. They left two children. Orval C. lives in the home of his aunt, Mrs. Overman and Harry R. Lives with Mrs. Rose, in Madison county.



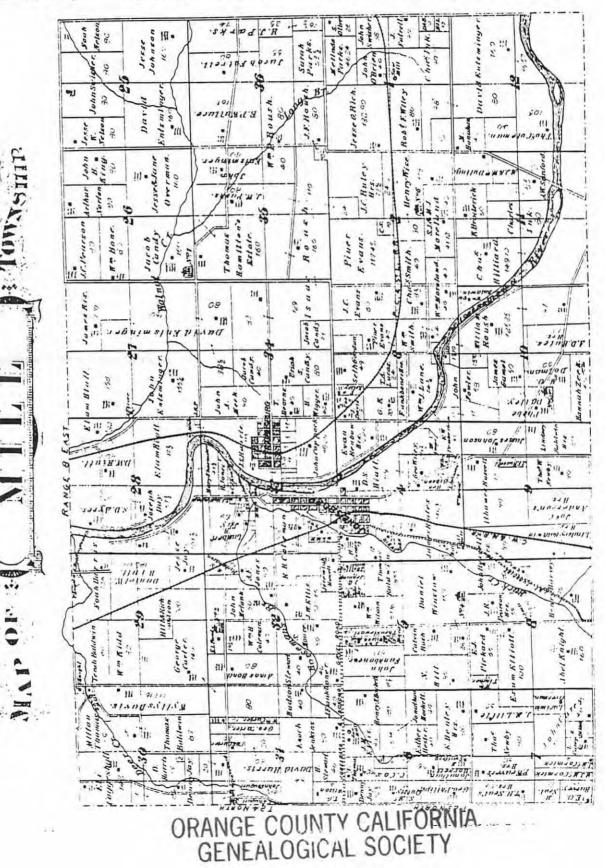
WALNUT CREEK CEMETERY MILL TWP. GAS CITY, IN. N."H" Street FERENCE ONLY

((Swisher, Henry A. Swisher, Nancy Willson, Thomas (Wallace)Winston, Wm. ((Wallace, Mary

14 Nov.1877, 42y. 1m.9d.))) 12 Jul. 1877. (11m. 11d) w/o H.A. & d/o E.J. Evans (1) Sept. 1840, 29y.5m. 4d. (s/o B.P. & E.A. Wallace) (11 Feb.1863, 21y.11m.11d.)

s/o B. P. & E.A. Wallace

30 Apr. 1841, 1y. 11m.23d.))



page 13

EAST SIDE, NORTH TO SOUTH

Row one 1877-1879 Parks, Leona May Nelson, Wm. R. 1863 -1913 McGinness, Emmett W. 1912-1913 1894-1894 McGinness. Willie McGinness, Bertha 1872 - 1894 Row two 7 Jul. 1862-16 Feb. 1888 7 July 1862-16 feb. 1888 Nelson, Mary L. Nelson stone, marking plot 1836-19 blank 1836 - 19 Father 1839-1910 Mother 1839 - 1910 1869-1912 Nelson, John W. 1869-1912 Row three Mother 1875-1950 Nelson, Josie M. Father 1870-1946 Nelson, Steve W. Broken marker 22 Jan. 1914, 20y. 9m. 18d. Nelson.John W. (Thomas Fun. Home) Nelson, Thelma Phyllis (Thomas Fun. Home) 17 Sept. 1914, 1m. 21d. Nelson, John G. 16 Sept. 1843-25 Oct. 1906 22 Aug. 1860 - 26 May 1885 Nelson, Wm.B. 15 feb. 1873 - 11 Sept.1875 Nelson, Willard 18 Feb. 1879 - 4 Dec. 1905 Nelson, Bird E. Row four Overman, Wm. Cary 27 Sept 1886 - 5 July 1898 1853 - 1937 Overman, Elisha w/oElisha 1861 - 1886 Overman, Martha R. 28 July 1882 - 2 Dec.1882 Overman.Leander 6 Sept. 1862 -1y.6m. 16d. Baird Frank Leslie s/o W.R. & S.A. Baird d/o L.D. & M. Pierce 9 June 1855 Pierce.Infant w/o L.D. Pierce 12 Sept.1863 ,40y.11m.25d. Pierce, Matilda Adamson, Moses & Mary Row five s/o L.D.& M. Pierce 20 ? 1845,age 11d Pierce, Isaac D. 22 Nov.1847, 27y. s/o John & Sarah Entsminger Entsminger, Wm. Broken footing Entsminger, John 6 Sept 1872/3, 80v.3m.13d. same stone as Sarah Entsminger, Sarah w/o of John 30 sept. 1857, 58y.6. **Broken Stone Broken Stone** Entsminger, David 21 Nov. 1878, 59v.5m.2d. Entsminger. John E. s/o D.& M.A. Entsminger 6 Nov. 1882, 24y. 1m. 12d 25 May 1848, 23y.10m.15d. w/o D. Entsminger Entsminger.Melvina 27 Feb.1900,9v.9m.4d d/o W.H.& L.A. Roser Roser, Clara E. 1858 - 1939 Roser, Wm.H. same stone as Lydia a.

.

Roser, Lydia A.	same stone as Wm.H.	1866 - 1940
Row six		
Winston, Wm.	broken stone	
Willson, Thomas	loose stone	29 Sept. 1840, 29y. 5m. 4d.
Roush, Florence J.	d/o Wm.& Jane Roush	8 Mar. 1876, 17y. 7m. 24d.
Roush, Sarah	d/o Wm.& Jane Roush	13 Oct.1845, 3y.9m.11d.
Roush, Infant	d/o Wm.& Jane Roush	5 Nov.1848
Roush, Isaac S.	s/o Wm.& Jane Roush	16 Mar. 1863, 18y. 5m. 21d.
Roush, Mary	w/o John Roush	24 Jan. 1857, 79y. 1m. 28d.
Roush, John		15 May, 1852, 74y. 1m. 12 d.
Miller, Hannah	w/o Abraham Miller	5 April 1879,83y.11m.10d.
Row seven		
Parks, Sarah	w/o S.Parks	6 Jan. 1889, 78y. 9m. 4d.
Parks, Silas		27 Oct. 1857, 51y. 2m. 5d.
Parks, Caroline	d/o S.& S.Parks	27 Oct. 1837, 3y. 8m. 3d.
Parks, Margaret Baumb	augh	9 Oct. 1855, 77y. 4m.
Horton, Robert		11 Nov. 1853, 56y. 11m. 12d.
Dunwoody, Elizabeth	d/o A.& J. Dunwoody	11 July 1845, 2y. 3m. 12d.
Row eight		
Adamson, John		14 Oct. 1837, 65y.
J.H.		151 1055 7
Hiatt, Sarah E.		15 June 1855, 7m. 6d.
Creason, Maria	w/o Willis Creason	8 Jan. 1845, 36y. 9m. 18d.
Huffman, Armsteas?	s/o A.& C. Huffman	4 Sept. 1842, 10m. 4d.
Creason, Willis		4 June 1858, 39y. 3m. 20d.
Patterson, Leander	s/o A.& E. Patterson	5 Jan. 1857, 1y. 7m. 20d.
Patterson, Infant	s/o A.& E. Patterson	12 Oct. 1853. 9 days
Patterson.Harvy	s/o? & M. Patterson	10 Jan. 1852, 24y. 10m.
Row nine		
Patterson.Mary	w/o Andrew Patterson	22 Jan. 1862, 65y. 2m. 7d.
Patterson, Andrew		20 July 1849, 48 yrs.
Patterson, Infant	s/o Andrew & Mary	26 Jan. 1831/4 28days
Patterson. John	-	3 Sept. 1838, 46v. 6m. 20d.
Patterson, John M.D.	s/o J.& N. Patterson	11 Feb.1842, 5y. 7m. 22d.
J.P. Hight Frances	s/o Wm.& Sarah J.Hiatt	30 Nov.1849, 8m. 11d.
Hiatt, Frances Patterson, Mary E.	d/o S.& L. Patterson	11 Oct.1853, 1y.5m.11d.
Patterson, Joshua D.	s/o S.& L. Patterson	29 July 1850, 5m. 10d.
Patterson, Joshua D. Patterson, Wm.A.J.	s/o (Ella?) Patterson	7 Oct. 1866, (stone broke)
Patterson, WIII.A.J. Patterson, S.A.	av (Lina: / I attersoft	11 May 1864? 45y. 4m.19d.
Miller, Celina	w/o Jeremiah Miller	7 Feb.1872, 43y.29d. (stone broke)
Patterson, Phebe	w/o W.S.Patterson	16 June 1897, 75years
rallerson, filede	W/U W.D.I attoison	

Row ten

pront -----

Roberds. Benjamin		31 Dec. 1841, 24y. 10m. 9d.
Hiatt, Lucinda	w/o Aaron Hiatt	Jan. 1847, 32y. 7m. 26d.(stone Loose)
Hiatt, Robert	s/o A.& L. Hiatt	22 Aug.1847, 9m. 19d.
Hiatt, Infant	s/o Aaron & Sara Hiatt	11 June, 1849
Hiatt, Lorinda	w/o Eli Hiatt	17 July 1849, 29y. 6m.11d.
Robard, Anna	w/o Joseph Robard	22 Nov.1846, 77y.9m.10d.
Patterson, Mary C.	d/o A.& M. Patterson	10 Oct. 1850, 10y. 1m. 25d.
Hiatt, Eliza J.	d/o E.& L. Hiatt	29 Mar. 1841, 2m. 21d.
Hiatt, Elizabeth	d/o A.& L. Hiatt	4 June 1841, 2y. 1m.2d.
Adamson, Sarah	w/o John Adamson	11 June 1855, 58 yrs
Horner, John		12 May 1855 66y. 3m. 28d.
Horner, Elizabeth	w/o John Horner	21 Mar. 1858, 62y. 2m. 23d.
Horner, Margaret	w/o Geo.Horner	25 Oct. 1854, 31y. 3m. 19d.
Horner, Keziah	d/o J.& E. Horner	14 Mar. 1856, 22y. 10m. 20d.
Deve alguer		
Row eleven		
Adamson, Wm.	s/o J.& S. Adamson	13 Apr.1842, 15y. 7m. 19d.
Adamson, John	s/o J.& M. Adamson	3 Feb. 1853, 1y. 21d.
Adamson, Sarah H.	w/o Joseph Adamson	31 Oct. 1843, 25y. 7m. 13d.
Row twelve		
	s/o Robert & Mary Broderick	20 mar. 1860, 1y. 1m. 16d.
Broderick, Cyrus C.	(Rev.) same stone as Sophia	25 Sept. 1810 - 24 June 1890
Roberds. Phineas	same stone as Phineas	8 Jan. 1811 -27 Nov. 1843
Roberds. Sophia	same stone as Phineas	6 yrs. died 1853
Broken stone	d/a D Manmart (lagga state)	1 Oct. 1860
Newport. Lucinda	d/o R_Newport (loose stone) s/o Samuel & Bulah Malcom	16 Jan. 1853, 7y. 9m.7d.
Malcom, Wm.	d/o E. & N. Hillman	29 Oct. 1842, 11y. 5m. 24 d.
Hillman, Rachel	w/o Samuel Malcom	18 Mar. 1857, 46y. 2m. 12 d.
Malcom, Bulah	d/o ? Fanning	6 Dec. 1860, 4y. 11m. 11 d.
Fanning, Mary M. Fanning, Mandy J.	d/o C.W. & M. Fanning	13 Sept. 1868, 5m. 15d.
Failung, Mandy J.		
Row thirteen		
Roush, Sarah Eliza	d/o W. & J. Roush	oct. 1845, 3y. 9m. 3d.
Fanning, Henry		1874 - 1946
Broken stone,	illegible	
Slate stone	illegible	
Fanning, Mary		1847 - 1918
Fanning, Geo. W.	Co, F 34th Ind. Inf.	
Adamson, John	Loose stone	24 May3m
Adamson, Phebe A.	d/o J. & M. Adamson	27, Oct. 1851, 1y. 2m.
Koup. Lida		1862 - 1896
Hopzair. Elizabent	w/o Pearson Hozair	14 Nov.1853,57y.7m.14d.
R.H Hillman, (broken stone)	d/o Mary a. & Henry Hillman	14 Sept.1853, 9m.25d.
Row fourteen		
		0 I 1940 10 I 1017
Troxell. John	F.C.D. 34 Ind. Inf.	9 Jan. 1840 - 19 Jan. 1917
Troxell, Milley	same stone as John	16 Oct. 1843 - 15 Feb. 1915

,

.

illegeble. Elizabeth Hiatt, Josiah	w/o Joshua C?	3 Dce. 1850, 48y.9m.19d. 15 feb. 1852, 56years
Trader, Loraine I.	same stone as Herbert	1925 - 1973
Trader, Lerbert G.	same stone as Loraine	1921 - 1970
Row fifteen		
Hamilton, Mary	d/o Thomas & Elizabeth	8 June 1862, 15y. 5m.13d
Hamilton. Thomas	s/o Edwin & Nancy	22 feb.1857, 67y. 4m.28d.
Hamilton, Elizabeth	w/o Thomas Hamilton	13 April 1877, 69y.7m.15d.
Nelson, Geo. W.		1 April 1866 - 25 Dec. 1866
Swisher, Ellen	w/o H.A. Swisher, d/o J.& C. And	rew 31 Dec. 1866, 32y.4m. 18d.
Swisher, Mary A.		14 Nov. 1877, 42y. 4m. 9d.
Swisher, Nancy	w/o H.A. Swisher, d/o E.J. Evans	12 Jul.1877, 37y.
Swisher, Eliza	d/o Henry & Ellen Swisher	9 sept 1861, 1y. 4m. 4d.
Roush, Infant	c/o W.& J. Roush	18 Nov. 1848, 1day
Mother		• · · ·
Father		
Day, Elvira Rush		1859 - 1890
Rush, Elvira Day		1859 - 1890
Wm.		
DAY, big stone		
Alfred		
Elizabeth		
Rachel		
Day, Mary B.		1857 -1887
Day, Mary D. Day, Joseph		1869 - 1888
Trader, Thelma		1922
Ritter, Blanche R. Foster		1891 - 1940
Ritter, Riley E.		1873 - 1936
illegible, Elizabeth	(metal plate, Raven Fun Serv.)	1866 - 1941
Broken stone	(mean prate, rai ven rai oor)	
Trader, F. Delbert		1952
Trader, Eva A.	(wife of George	1890 - 1963
	(WIG OF GOOLE	1900 - blank (deceased)
Trader. George D.		
Row sixteen		
Bay, Nancy	w/o W.E.Bay	6 Mar. 1870, 26y.4m.6d.
Broken stone		
Broken stone		
Broken stone		18y. 2m. 23d
Hillman, Elizabeth	d/o W.R.& E.J. Hillman	25 June, 1875. 15 days
Hillman, Elizabeth Jane		10 June, 1875, (age worn away)
Nelson, Louisa	d/o J.W.& C. Nelson	25 May 1858, 8m. 2d.
Swisher, John	s/o H.A. & E. Swisher	20 Aug. 1879, 17y.10m.2d.
Hillman, Nancy	w/o B.Hillman	4 Jan. 1864, 65y. 2m. 16d
Hillman, Nancy Jane	d/o D.H. & S.E. Hillman	11 Oct. 1864, 15y. 4m. 2d
Hillman.?? Daniel		17 Aug. 1868, 42y. 1m. 16d.
Winslow. Sarah	w/o Daniel Winslow	12 Sept 1876, 42y. 8m.27d.
Hillman, Mary E.	d/o D.H. & S.E. Hillman	9 Oct. 1871, 17y. 20d.
Lelless, Ellen Carol	w/o Frank A. Lelless	28 May 1898, 22y.8m. 22d.
Hillman, Curtis		1850 - 1904
Hillman, Margaret Rus	h same stone as Curtis	1852 - 1915

•

.

	MILL I WP. GAS CITT.IN	, N. II Shot
Hillman, Ethel Hillman, Collvin Hillman, Frank L.	Mother	1880 - 1919 1876 - 1966 1909 - 1989
Row seventeen		
Nelson, Lucy A. Wright, Sarah Nelson, Wm. Broken stone	w/o Jackson E.Nelson d/o& C. Wright	1 Jan. 1863,(stone broken) (stone broken) 17 Dec. 1874, 72y. (stone broken) 23 feb. 1873, 66 yrs.
Nelson, Jackson E. Parks, Isaac	(broke into 3 pieces)	27 Dec. 1862, 28y. 6m.11d. 22 Mar. 1840 - 18 Oct.1908 26 April 1850 - 30 Oct.1921
Parks, Hannah A. Parks, Infant stone, blank	same stone as Isaac s/o E.& C. Parks	24 June 1892 (our darling)
Linville, Infant Linville, Infant	s/oJ.M.& M. (double stone) d/o J.M.& M. (double stone)	8 Sept 1878, 8days 23 Sept 1875
Row eighteen		
Griffith, Corda M. Grifftith, Anna E. Overman, Infant	ch/o M/N. & J.M. Griffith ch/o M/N. & J.M. Griffith s/o a.D.& M.L. Overman	5 Jan. 1881, 1y. 2m 8 Jan. 1881, 9y.2m.2d 29 aug 1875, 3d. (metal stone)
Row ninteen		
Stone. lettering worn aw Stone. lettering worn aw Gross	-	
Hoover, Martha J. Hardy, Cora May		1868 - 1914 1887 - 1920
Row twenty		
Morgan, Marie A. Linville. Elizabeth Morg George, John F. George, Nancy J.	d/o W.A. & L.A. Morgan gan (Mother)	18 sept.1894 - 24 Nov.1908 1866 - 1941 1843 - 1941925 1848 - 1923
Stone. worn smooth Swisher. Malinda	w/o John Swisher	20 Oct. 1888. 70y.5m.5d.
Row twenty-one		
Mills, Infant Pearson, Shadrach Pearson, Sarah J. Hiatt, Otis C.	s/o Joshua & Olive Mills w/o Shadrach	11 Sept. 1908 - 7 Oct. 1908 6 Oct. 1840 - 19 Feb. 1919 18 Oct. 1839 - 23 Jan. 1913 1893 - 1946
Row twenty-two		
3 cement posts, 4 x 4 i	nches	
Hiatt. Alonzo T. Hiatt. Emma C. 1 cement post. 4 x4 inc	(Dad) (Mom)	1871 -1941 1874 - 1948

, , , ,

~

i s

.

Row twenty-three		
Smith. Betty		1887 - 1919
Smith, Infants		
Albert		1918 - 1919
James		1914 - 1915
Smith, James H.		1888 - 19 blank
Ewers, John		24 Oct. 1875 - blank
Ewers, Nora	w/o John	10 Nov. 1868 - 25 July 1907
Sons of Nora Ewers		
Harley Moore		20 Oct.1891 -23 Feb.1904
Ralph Ewers		15, 1895 - 4 Dec.1903
Clyde Ewers		4 Feb. 1902 - Apr. 2, 1902
Harley		
Ralph		
Clyde		
Claude		
Chester		
Goley, John		1853 - 1917
Goley, Nancy L.	same stone as John	1863 - 1925
Cline, Isabel	(Mother)	1843 - 1919
Row twenty-four		
Hacker, Edna	(Mother)	1889 -1930
Hacker, George	(Son) same stone as Edna	1928 -1931
Berry, Georgia A.		1872 - 1936
Surber, Wanita M.	same stone as Fred	1921 -
Surber, Fred R.		1919 -
Armstrong. Ronald Howa	ard	19 27 -
Armstrong, Charles L.	(Father)	1887 - 1954
Armstrong, Mary Goley	• •	1892 - 1942
Bassett, Albert J.		1892 - 197 3
Bassett. Marie G.		2 Nov.1897 - 12 Sept.1985
Row twenty-five		
Vost Ludia Mostha		1976
Vest. Lydia Martha Sims. Minnie P.	(Mother)	1875 - 1957
Sims, Gerald L.	(Monter)	Feb Aug. 1925
Sims, Gerald L. Sims, Henry C.		1854 - 1924
Voland, Ronald E.		1945 -1945
Hillman, Lorena Hunt		1900 - 1953
Stone, illegible, loose		
Stone, megiole, loose		
Row twenty-six		
Gear, Alice M.		1924 - 1982
Johnson, Carrie M.	same stone as Horace	1898 - 1964
Johnson, Horace A.		1899 - 1973
Johnson,		13 June 1951
Hillman, Thomas E.		1861 - 1940
Hillman, Georgiana H.	same stone as Thomas	1859 - 1925
-		

Row twenty-seven

· · · ·

broken stone, illegible

Row twenty-eight

Moore, Ela Watson, Verlin E. Tomlinson, Patricia Lou Tomlinson, James Robert Olinger, Guy Olinger, Phillip Olinger, Clara Wolf, Livi Wolf, Miranda	Father (baby shoes) (painted on cement stone) (painted on cement stone) same stone as Phillip same stone as Levi	21 June 1871 - 17 Oct. 1917 14 July 1921 - 7 May 1922 Mar. 1936 - Sept 1936 Dec. 1934 - Aug 1935 1880 -1940 1853 - 1916 1852 - 1920 1852 - 1915 1858 - 1927
--	---	---

This reading and recording of the Walnut Creek Cemetery was done by Jackie C. Penrod Thomas, and Patricia J. Revis Roth, in the summer of 1995. At the time the VFW of Gas City was keeping it mowed, so it was in fairly good shape. I am still not sure just why it is called Walnut Creek Cemetery, as Walnut Creek lies about a half mile to the north. I grew up in the area, and my mother, grandparents and G-grandparents have all lived in the area. There was never any mention of a church standing at the site.

The following was written by the DAR in the 1940's, following that is a list of cemetery readings also done by the DAR in the 40's, some of our readings are different. I will include these.

This old cemetery a little north and a half mile east of Gas City dates back to the very earliest days of the county. Silas Parks came to the county in 1835 and in 1837 his little daughter. Caroline died of croup and was buried here. The history of 1883 names her and "ason of Isaiah Roberds as being the first deaths and both were interred in Walnut Creek cemetery.

Diligent inquiry did not reveal any one who could remember that a church ever stood here. A grand-daughter of Silas Parks said that she remembered hearing her mother say that her grandfather pereached in a little log church that stood near this cemetery, but she has no knowledge of what happened to it. Silas Parks was a minister for the Disciples Church and a man prominent in County affairs.

Record Book B. page 186, in the Grant Co. recorder's offices says "From John Adamson to the trustees of C. Church this indenture is made and concluded this faourteenth day of Feb., in the year of our Lord eighteen hundred and thirty eight --by and between JOhn Adamson and the society stiled (styled) by the name of the Christian Church in said county on Walnut Creek and lying in said county"---Then follows a description of the land --"for express purpose for burying ground and meeting house. Sarah Adamson, wife of John Adamson doth hereby relinquish her right of dower to the abouve described tract of land.

William Roberds

Geo W. Heltin

On Page 187 of Record Bo. I, John Troxel and his wife Anna deed "a parcel of ground" to this same church for the sum of twenty five cnets. John Adamson received the sum of one dollar for his land.

This cemetery is sometives referred to in the History books. as the Lower Walnut Ck. Graveyard.

Adamson. John S. Adamson. Sarah Broderick. Cyrus C. Brumbaugh, Margaret,	S/o J.& M. w/o John s/o Robt. & Mary	3 Feb.1853. (4yrs) 11 June 1855 58y.(2m.23d) 20 Mar.1860, 1y.1m. (4d) 9 Oct.1855. 77y. 4m. 3 CMC to CMC
Y: 100;	I JALLOBA	INGE COUNTY CALIFORNIA ENEALOGICAL SOCIETY

Indiana Grant Co.

WALNUT CREEK CEMETERY MILL TWP. GAS CITY.IN. NOT STORES REFERENCE ONLY

Creason, Maria Creason Willis (Entsminger, Aleander) (Entsminger, Caroline) (Entsminger, Mary A.) (Entsminger, Wm.) Fanning, Mandy (Jane) Fanning, Mary M. Griffith, Anna E. Griffith, Corda Hamilton, Elizabeth Hamilton, Mary Hiatt, Eliza J. Hiatt, Elizabeth Hiatt. Infant Hiatt, Sarah (J) Hillman, Daniel Hillman, Elizabeth (J.) Hillman, Elizabeth Jane (Hillman,Louis) Hillman, Nancy Jane Hillman, Rachel Horner, Elizabeth Horner, Margaret Huffman, (Armstead) Koup, (Lida) Malcom, Wm. (McGinness,) Bertha (McGinnis) Emmet (Malcom, Martha R. (Nelson, Elisha (Nelson, John Nelson, Geo. W. Nelson, (Lacy) A. Nelson, Wm. R. Newport, Lucinda (M) Overman, Elisha Overman, Infant Parks. Caroline Parks. Sarah Patterson, Infant Patterson, Joshua D. Patterson, Leander Patterson, Phebe ((Patterson, Benjamin S. ((Patterson, Celina ((Patterson, Nancy Patterson, (Samuel) Patterson. Wm. Pierce, Isaac (Emtsminger, John ((Roberts)) ?? Benjamin. Roush. Infant Swisher, John

w/o Willis

٢

(d/o David & Mary) (w/o D. Entsminger) (s/o John & Sarah) d/o (G) & M..Fanning d/o (Jacob & Marinda) d/o (M.J.) & J.N.) d/o (M.J. & J.N.) d/o (M.J. & J.N.) w/o Thomas d/o Thomas & Elizabeth d/o E.& L. d/o A.& L.(S) s/o Aaron & Sarah s/o Wm.& Sarah J.

d/o W.R.& E.J. w/o W.R. (s/o Pheneas & Ann) d/o D.H. & S.E. d/o (B) & N. w/o John w/o Geo. s/o A.& (G)

s/o Samuel & Bulah

d/o Samuel & Bulah s/o John C.& S.H. s/o John C. & S.H.

w/o Jackson E.

s/o A.D. & M.(I) d/o S.S. w/o S. s/o Andrew & Mary s/o S.& L. s/o A.& E. w/o W.S. s/o J.& N. w/o Jeremiah w/o John

s/o El(?) 7 O D.. (29 s/o John & Sarah Emtsminger


d/o Wm.& Jane s/o H.A. & E. ORANGE COUNTY CALIFORNIA

8 Jan. 1845, (35y.) 9m. (12d.) 4 June (1852) 39y. (2m., 10d.) (30 Jan. 1849.24v. 10m. 15d.) (Nov 17, 1860, 6v. 2m.21d) (15 Feb.1878, 56y. 8m.26d.) (22 Nov.1847, 27y.) 13 Sept. 186(3), 5m.15d. 6 Dec. 1860, (1y.) 11m.11d. 8 Jan. 1881, 9y. 2m.2 d. 5 Jan. 1881, 1v. 2m. 13 Apr. 1877, (39y) 7m.15d. 8 Jan. 1862, 15v. 4m. (13d) 29 Mar. 1841, 2m. (12d) 4 June 1841, 2v.(4m.) 2d. (1) June, 1849 15 June 1855, 7m.6d. 17 Aug.1868, 42y.(8m. 27d.) 25 June 1875, 15d. 10 June 1875 (34y.4m.25d.) (14 Sept, 1853, 9 mo.) 11 Oct. (1863) 15y.1m.7d.) 29 Oct. 1842, 11y.5m.24d. 21 (May) 1858,62y.2m.23d. 25 Oct.(1859) (34y.) 3m.19d. 4 Sept. 1842, 10m.4d. 1862 -1896 (10 Jan. 3y.)

18 June 1853. 6y.7m. 18d.) 25 Jan. 1869, 5m. 5d.) 15 Jan. 4m. 5d) 1 Apr. 1866- (6) Dec. 1866 1 Jan. 1863, (DAR also listed stone as broken) (7 Dec. 1879, 72y.) 1 Oct.1860,(DAR, stone broken) d/o R. (1852) - 1937 Row 4 29 Aug. 1875.3 days 27 Oct. 1837. (6y.) 6 Jan. 1889 (73y) 26 Jan. (1847, 11days) 29 Jul. 1850, 5m.(1d) 5 Jan. (1856, 1y.2m.20d) 16 Jun 1897. 75y (11m.8d) 7 Apr. 1862, 23y. 5m. 2d.)) 8 Feb.1872, 43v.29d.)) 9 Sept. 1870, 76y.7m.6d.)) 11 May 186(9). 7 Oct. 1866, (6y. 10m.) (29 Nov.) 1845 31 Dec.1841, 24y. 10m.9d. 5 Nov. (1845) (20) Aug. 1879, 17y.10m.(8d)

GENEALOGICAL SOCIETY

page 12



Indiana Grant Co.

OCCGS REFERENCE ONLY

HOG CREEK, OR JEFFERSON CEMETERY (Two and one fourth miles west of Upland and one fourth mile north, near Upland Gas City Road)

- 1 Elizabeth, wife of I. Ballenger, b. Dec. 13,1827, died Sept. 14, 1892
- 2 Catherine, wife of Robert Wright, d. Nov. 18, 1885; 70y.8m.18d.
- 3 Robert Wright, d. Feb. 12, 1895; 79y. 27d.
- 4 Jeremiah Jacks, d. Mar. 11, 1890; age 70y.7m.17d.
- 5 Hester, wife of Jeremiah Jacks, died Dec. 6, 1897; 74y.5m.26d
- 6 David Ballenger, d. May 5, 1842, 28y. 9m. 12d.
- 7 Sarah, wife of Wm. Graves, d. April 10,1860, 40y. 4m. 20d.
- 8 Mary, wife of G. M. McCoy, died Aug. 4, 1859, age 43y., 7m.
- 9 Elizabeth, wife of Thos. Looker, died Sept. 18, 1887; 73y. 5m. 16d.
- 10 Isaac Ballenger, b. Feb. 29, 1820, died Aug. 2, 1881
- 11 Rachil, wife of Wm. Looker, 1788; d. July 30, 1854
- 12 Noah Bowers, 1794; d. Sept. 15, 1854
- 13 Phoebe, wife of N. Bowers, 1787; d. June 11, 1855
- 14 Samuel H. Bowers, 1819; d. June 6, 1892
- 15 Sarah, wife of Samuel Bowers, 1830; d. Feb. 3, 1902
- 16 James ballenger, 1796, d. May 24, 1874
- 17 Benjamin Fuller, Feb. 4, 1815, d. Dec. 28, 1882
- 18 S. C. Fuller, Nov. 29, 1833, d. July 22, 1901
- 19 Bazzell Shoemaker, 1812, d. dec. 23, 1881
- 20 John W. Ballenger, Nov. 1, 1825, d. Feb. 25, 1901
- 21 Malinda, wife of J. W. Ballenger, July 9, 1835; died jan. 20 1901
- 22 Geo. W. Leonard, 1805; died Dec. 24, 1871
- 23 Jas. Morris, 1819; died Sept. 24, 1845
- 24 John Johnson, 1819; died Sept. 24, 1845
- 25 John Walker, 1809; died July. 24,, 1845
- 26 Emily, wife of Wm. Mitchell, 1809, died July 21, 1888
- 27 David Troxell, 1813, d. March 8, 1851
- 28 James Smith, 1804, d. April 30, 1859
- 29 Mary, wife of James Smith, 1788, Sept. 2, 1863
- 30 Martha Ann, wife of Peter Niccum, 1790, d. Oct. 18, 1853
- 31 Rubin Kidner, 1809, d. March 28, 1870
- 32 Daniel Keever, 1819, d. Mar. 18, 1895
- 33 Eliza, wife of D. Keever, 1789, d. Sept 12, 1876
- 34 Samuel Hodson, 1801, d. Oct. 12, 1866
- 35 Hester, wife of S. Hodson, 1892, d. July 30, 1872
- 36 John Jacks, 1778, d. Mar. 20, 1869
- 37 Phoebe, wife of John Jacks, 1782, d. Dec. 30, 1853
- 38 Phoebe, wife John Adamson, 1822, d. feb. 10, 186?
- 39 James S. Currens, 1806, died Aug. 2, 1869
- 40 Wm. Hoffman, 1829, d. May 6, 1879
- 41 Christina, wife of W. Oliver, 1821, d. Sept. 6, 1886
- 42 Winburn Oliver, 1816, d. feb. 4, 1885
- 43 Thomas Myers, Feb. 24, 1818, d. Nov. 27, 1902
- 44 Lucinda Myers, May 9, 1829, d. June 9, 1907
- 45 Jessie Johnson, Aug. 8, 1824, d. June 17, 1914
- 46 Elizabeth Johnson, 1826, d. Jan. 25, 1902
- 47 James Johnson, Nov. 2, 1821, d. Dec. 1, 1910
- 48 Henriette Fisherback, April 20, 1820, d. July 11, 188?
- 49 Christian Fisherback, July 24, 1819, died Aug. 3, 1901
- 50 Frederick Fisherback, 1817, d. Jan. 5, 1892
- 51 William Mitchell, d. Jan. 6, 1871, 63y. 6m. 11d.
- 52 James S. Currens, 1806, d. Aug. 2, 1869
- 53 Elizabeth Currens, 1800, d. July 8, 1872, 71y. 8m. 4d.
- 54 Elizabeth C. Jadden, 1812, d. Sept. 30, 1883, age 71y. 2m.

ORANGE COUNTY CALIFORNIA GENEALOGICAL SOCIETY

John W.	9y.	IN.
Barbara	5y.	IN.
Elizabeth	4y.	IN.
Thomas D.	3 mo.	IN.

CEMETERY RECORDS FROM "LEST WE FORGET"


JONESBORO CEMETERY LOCATED IN GAS CITY

- 1. Jacob Candy, 1820 1907
- 2. Hannah Jacobs, 1824 1902
- 3. Ann Lewis, 1829 1897
- 4. Jesse Cummins, 1827 1908
- 5. Lois Ann Cummins, 1827 1908
- 6. _____ Futrell, 1829 1875
- 7. Cynthia Stewart, 1838 1874
- 8. Sarah Whitson, 1809 1892
- 9. Samuel B. Houck 1825 1905
- 10. Mary A. Houck 1825 1905
- 11. Edward Bird 1804-1870
- 12. Elizabeth Bird 1808 1893
- 13. Elizabeth Hastings 1814 1889 7y.10m.1d.
- 14. Lucinda Overman 1840 1902 62y.5m.16d
- 15. John Smith 1809 1888 79y. 9m. 8d.
- 16. Mary Ann Smith 1814 1890 76y.7m.17d.
- 17. Elizabeth Dowling, 1814 1901
- 18. William Dowling 1829 1910
- 19. Caroline E. Hubert 1827 1895
- 20. Sarah Havens 1806 1878
- 21. James H. Lark 1789 1873
- 22. Sarah H. Clark, 1796 1885
- 23. Charles Smith 1813 1879
- 24. Beulah Haines 1823 1879
- 25. Moses Luce, age 91y. 5m. 14d.
- 26. Hannah Arnett, 1818 1904
- 27. Isaac Roush 1813 1896
- 28. Mary Roush (wife) 1817 1897
- 29. S. G. Hoover 1835 1902
- 30. Wm. Ellers 1836 1907

ROWLAND CEMETERY (One and three-fourths miles southwest of Sweetser

- 1. Ruben Rowlan, died Nov. 2, 1867, born Nov. 2, 1797
- 2. Almanda L., wife of J.J. Street, died May 3, 1872; age 43y.
- 3. Leonard, husband of Julia A. Allen, died June 15, 1869; age 38y.3m.24d.
- 4. Phoebe J., wife of J. Harrell, died Oct. 23,1850, age 33y.1m.14.d.
- 5. Elizabeth, wife of John Wood, died Nov. 1, 1862; age 66y.7m.9d.
- 6. Elizabeth, wife of Wm. Sharp, died Oct. 1, 1862, age 66y.7m.9d.
- 7. Ellen Wood, died April 10, 1863, age 25y. 11m., 9d.
- 8. Elizabeth Wood, died Nov. 1, 1862, age 76y. 3m. 15d.
- 9. Lewis f. R. Morgan, died Mar. 2, 1877; age 76y.3m.15d.
- 10. Louisa, wife of August Herbst, died Feb. 21, 1875; 48y.10m.15d.

194034() . (][Al[]]]



OCCGS REFERENCE ONLY

"Witness our hands and seals. JOSEPH W. HILL, 'JONATHAN P. WINSLOW, 'DANIEL WINSLOW. "Subscribed and sworn to before me this 30th day of July, 1883, "ALFRED BARNARD, "Justice of the Peace."

On Aug. 1, 1883, JONATHAN P. WINSLOW purchased of DANIEL WILSON, administrator of the estate of JESSE E. WILSON, thirty-eight shares of stock. At about the same date eleven shares of stock were assigned to NIXON RUSH, JR.

JONATHAN P. WINSLOW continued to serve as President and secretary of the company until July 17,1886, when he was succeeded by CHRISTOPHER HILL.

On May 14,1892, JONATHAN P. WINSLOW was again elected president. Z.M. GOSSETT was chosen secretary. On July 12,1892, forty one shares were assigned to Dr.A. HENLEY.

For the month ending Aug.1,1892, the receipts for toll were as follows: Gate No. 1, \$30.00; Gate No.2, \$52.66, Gate No. 3, \$42.21, sept.1892, the receipts reached high-water mark. The report of receipts on Oct.1, for the preceding month, was as follows: Gate No.1, \$50.05, Gate No.2, \$98.62, Gate No.3, \$39.72, making a total for the month of \$188,39.

On April 27, 1893, one hundred and twenty shares were assigned to SULLIVAN T. WAITE. In 1899 the Interurban line connecting Marion and Anderson had been completed and was in operation. It was doubtless partly due to this new and more convenient means of travel and partly to the fact that other gravel roads had been constructed that the income from tolls became almost negligible.

The records show that on Sept. 0,1899, the receipts for two months, July and August combined, amounted to but \$25.25. At this date SULLIVAN T. WAITE was president and Adeline Wright, Secretary. The JONESBORO 7 FAIRMOUNT TURNPIKE was taken over by the county on Jan. 9,1901, at which time the officers of the company gave a quit-claim deed for the property to the county commissioners.

'Any one riding over Fairmount Township at the present day will note the very level surface of the land," writes Dr. A. Henley, under date of Melbourne, Florida, April 14,1917. " It does not look nearly so level now as it did to the first settlers, before the forest trees and underbrush were cut away and the fallen timber removed that obstructed the natural drainage of the sloughs. I think it would be safe in saying that fiftey per cent of the landed surface was wet land, covered with water a portion of the year, too wet to cultivate until late in the spring, and was an uncertain proposition even then. For this reason the first comers selected land some what rolling, land that had the best natural outlet for the surface water, erected their cabins, but out roads on the ridges and the driest ground and as direct from one neighbor to another as was practicable.

COREY CEMETERY, VAN BUREN TWP., GRANT CO.IN.

	ADKINS, ELIZABETH	WELCH	1837 - 1915	
	ALEXANDER, SELELD	A H. WILSON	29 Dec. 1834 -	17 Nov. 1910
	ANDERSON, ELIZA, w		29 Aug. 1902	80yr. 2mo. 25 days
	ISAAC		9 Feb. 1879	66 yrs.
	WILEY s	on of 1. & E.	13 Aug. 1863	21 yrs.6mo. 15 days
	Co. 1 1	2 IN Volunteers, Orderl	y Sargent	
		IN Volunteers		
	BARNES, ALICE A.		1861-1919	
	JAMES W. so	on of C.& L.	7 April 1877	8yrs, 10 mo. 24 days
	LEWIS F.		1859 - 1916	
	MARY E. dau	of H.C. & L.	16 Feb. 1864	17 yrs. 11m. 22days
	BECK, NANCY J.		1848-1907	
	BIRD, HARRY son of R	W. & J.A.	12 Jan. 1888	
	BONE, EPHRAIM		OCT. 1868	64 years
	J. H.		21 Nov. 1851 -	- 13 Feb.1937
	M.E. wife of J.H.	dau.of W.O. & A.M. CO	OREY 23 Jun	e 1856 - 10 Oct. 1923
	MARY JANE da	u of E.E.	25 Sept. 1855	12yrs. 1mo. 24 days
	BOXELL, ELIZABETH	wife of R.B.		29yrs. 9mo. 7 days.
	BREWER, GEORGE	son of R.E.	10 Aug. 1872	6mo. 21 days
	JOHN		25 Feb. 1819-	14 May 1893
	MARY	dau of R.E.	22 Aug. 1872	7 mo. 5 days
ĺ				a dat was that the



ntensk

SARAH	IE		
BROWER, JAM		24 April 1864	lmo. 27days
	URAH wife of J.O.	11 Dec. 1868	26yrs. 8mo. 8 days
BURK, JOHN A		11 200. 1000	20910. 0110. 0 days
	ATHERINE wife of DAVID	12 Aug.1872	66yrs. 10mo. 26days
	AVID	14 April 1849	48yrs. 23 days
	AMES	17 July 1884	50 yrs. 9mo. 29 days
	ARY	9 July 1863	27yrs. 1mo. 10 days
	ACHEL L. wife of J.F.		
CARSON,	JOSEPH	7 Jan. 1855	32yrs. 1mo. 20 days
CHILTON,	T. J.	22 Nov.1885	32yrs. 8mo. 2 days
CLOUD,	ELIZABETH dau of NOAH & LY		
02002,	INF son of J.F. & m.	6 Oct.1869	
	JAMES	18 Feb. 1831 – 1	19 Jan, 1913
	CLARENCE son of J.W. & M.L.		
	JOHN T.	born 7 Aug. 184	•
	JOSEPH	2 Nov. 1874	70yrs. 9mo. 1day
	LUCINDA dau of NOAH & LYD		1841 – 15 May 1842
	LYDIA ANN	20 Dec. 1851 -	
	MARGARET dau of NOAH & L		BORN 15 Mar. 1835
	MARGARET wife of THOMAS		
	NATHANIEL son of J.& S.	2 April 1850	
	ROBERT	26 Dec. 1846 –	
	SARAH wife of JOSEPH	15 Oct. 1849	-
	STODGER son of J.& S.	17 Feb.1850	20yrs.10mo. 10 days
	SUSANNA dau.of J & S.	18 Aug. 1850	lyr. 10mo. 28 days
	THOMAS b. at Brownsville, Penn		
	WILLIAM son of NOAH & LYD		une 1836
	WILLIAM	24 Dec.1806 - 1	0 April 1894 87yrs.3mo.25days.
COCHRAN	EFFIE ALICE		
••••	JONAS ELMER		
CONNER	MARY A.	1832 - 1881	
CONWELL	BERT	5 May 1887 – 1	6 Aug. 1912
	CATHERINE A. dau.of J.A. & H		17 Nov.1857 8yrs.9mo.4 days
	J.D.	1841 - 1904	
	JAMES A.	5 May 1879 in t	he 67 th year of his age
	JEREMIAH son of J.A. & H.	2 Mar. 1845	9mos. 20 days
	MARY E. dau of J.A. & H.	29 April 1854	19yrs.4m. 27days
	MISSORIE wife of J.D.	1845 – 1910	
	PERRY D. son of J.A. & H.D.	31 Aug. 1869	
	VERN E.	1884 - 1909	
COREY	ANN MARIE	1 April 1860	21yrs. 10mo. 21 days
	CHARLOTTE C. wife of JOSEPI		. 1831 – 23 July 1852
	EMMA R.	23 April 1867 -	5 Aug.1930
	JANE A. wife of JOSEPH	23 Mar.1833 - '	7 Sept. 1907
	JOHN B.	20 Oct. 1858 - (6 July 1940
	JOSEPH	23 Mar. 1827 -	7 July 1906
	JUDGE S.	1862 - 1926	
	LAVANNER		
	MANERVA F. dau.of J.D. & J.	A. 5 Aug.	1877 17yrs. 3m.9 days
	PERY son of L.& M.E.	3 May 1876	1day
COSSIBOON	MAGGIE WELCH	1870 - 1895	
CROSSON ·	JOHN		
	MARY R. dau.of J. & F.C.	25 July 1871	15yrs. 3 days
			To be continued in the next issue.

....

r


.

~~

۰ ۲

:

ANKENDOR VITA 15 VINCALOUCAL SOCIETY



CGS REFERENCE ONLY

Pharaba	b.5-11-1839		Mary	9-3-1841	
Alice	b.2-22-1846	m	PHILLIPS		
Elizabeth	b.12-8-1851		Mark	5-18-1854	

Eliza 7-1-1844 d.7-15-1844 John A. 8-17-1849 Eli 6-3-1857

GRANT COUNTY INDIANA DIRECTORY 1901-1902

FRAZIER, Albert J. John A. Wm. K.

pg.740 pg.740 pg.740 Marion RFD #7 Marion RFD #6 Van Buren 40 acres 40 acres 195 acres

GRANT COUNTY MARRIAGES

FRAZIER, Charlotte J. & David P. Cubberly	7-19-1849
FRAZIER, Nathan W. & Martha Boots	8-18-1841

CEMETERY RECORDS

LUGAR CREEK CEMETERY

FRAZIER, John W. d. 20 Sept. 1885, 57y. 1m. 21d

FRIENDS SECTION, MARION IOOF

FRAZIER, Elizabeth, d/o A.& J. Frazier, 8 of 4th m. 1862, 10y.7m.12d.
Martha w/o Nathan Frazier, d.14 Oct.1864, aged 45y.9m.26d.
Mary w/o Nathan Frazier, d. 14 Dec.1839, aged 33y.5m.1d.
Nathan d.12 Jan.1875, 67y.3m.11d. (same stone as Martha and Mary)

COREY CEMETERY, VAN BUREN TWP., GRANT CO.IN.

Van Buren Township lies in the north east corner of Grant County and is drained by Black Creek and Little Black Creek which flow to the east and empty into the Salamonie River. The land in this township is generally low and in the early days had swamps which were named McCowen's Prairie, Kirk's Prairie and Tippy's. These prairies were covered with tall grass in the summer and with deep water in the spring.

The early comers selected the higher ground for the sites of their homes and proceeded to drain the swamps which gave them the fine farms that their descendants are enjoying today.

Stephen Corey came in 1839 and settled in section #11 of this township. He built his home on a bluff overlooking Black creek. Michael Roush entered land in the same section in 1836. His little daughter, Mary, died March 8,1840 and was the first to be buried in what is now called the Corey Cemetery.

In the early days the famous Fort Wayne, Indianapolis Road passed through Grant County. It passed the Corey cemetery to the east. Black creek is near by. This is one of the beauty spots of the county. It is off the main highway and the serenity of the spot make it such as one loves to find when the heart is bowed down. Native trees surround it and a deep carpet of grass prevents even a footfall from being heard.

Burials have been made here for more than a century. The pioneers of the township lie here in peace and their descendants are still being brought back to their fathers and mothers home.

Lavanner Corey was one of the early doctors of the county. In April of 1879 he and his wife and Lewis Landess and his wife deeded two and eighty-five hundredths acres to the Corey Cemetery Association. (The above was written by the DAR in the 1940's)





Lewgaria	бу	b.Ind.	twp.88	pg.202
Lauflin	2y	b.Ind.	twp.88	pg.202
FRAZIER	-		•	
Nathan	59y.	b.NC	twp.452	pg.127
Polly	48y.	b.NC	twp.452	pg.127
Jas. A. W.	14y.	b.NC	twp.452	pg.127
Nancy J.	12 y .	b.NC	twp.452	pg.127

....

r ,

FRAZIER

, i

,

Nathan W.	51y.	b.NC	twp.88	pg.183
Martha	41y.	b.Oh.	twp.88	pg.183
James	23y.	b.In.	twp.88	pg.183
Sarah	18y.	b.In.	twp.88	pg.183
Lydia	16y.	b.In.	twp.88	pg.183
Monroe	14y.	b.In.	twp.88	pg.183
Matilda	10y.	b.In.	twp.88	pg.183

FRAZIER

Alexander	52y.	b.Oh.	twp.277	pg.411
Aaron F.		23y. b.In.	twp.	.277 pg.411
Jane	45y.	b.Oh.	twp.277	pg.411
Pharibe	21y.	b.In.	twp.277	pg.411
Mary	18y.	b.In.	twp.277	pg.411
Alice R.	14y.	b.In.	twp.277	pg.411
John A.	10y.	b.In.	twp.277	pg.411
Elizabeth	8y.	b.In.	twp.277	pg.411
Mark	5y.	·b.In.	twp.277	pg.411
Eli J.	3y.	b.In.	twp.277	pg.411

.

.

.

••

FRAZIER

John	24y.	b.In.	twp.24	pg.331
Elizabeth	22y.	b.In.	twp.24	pg.331
Mary A.	4y.	b.In.	twp.24	pg.331
Joseph A.	8m.	b.In.	twp.24	pg.331

FRAZIER

Wm. A.	30y.	b.Va.	twp.669	pg.308
Mary	20y.	b.Va.	twp.669	pg.308
Susannah	3y.	b.In.	twp.669	pg.308
Annanias	10m.	b.In.	twp.669	pg.308

MISSISSINEWA M.M., birth and death records, Quaker Abstracts by Heiss

FRAZIER					
Alexander	b 3-25-1810	Jane	2-26-1817	Aaron	7-18-1837

The Corey Cemetery was read by Jackie C.Penrod Thomas and Patricia J. Revis Roth in the summer of 1995, The whole cemetery has been vandalized over the years, and was very difficult to read, many stones are missing, including Jackie's great grandparents stones. William and Katherine Storts Penrod and one of their sons is known to be buried in Corey Cemetery. * denotes a stone not found at this time, and () denotes a difference in the readings. Many stones were found in 1995 that were not included in the DAR's reading.

?

ADKINS, ELIZ	ABETH WELCH		1837 - 1915	
	SHELELDA H. V		29 Dec.1834 - 1	7 Nov.1910
ANDERSON, E		I. Anderson	29 Aug.1902	80yr.2mo.25days
I	SAAC		9 Feb. 1879	66 years
V	VILEY son of I	I. & E.	13 Aug.1863	21yrs.6mo.15days
	Co.I 12	th .IN. Vol. Orderly Sargent, Co.54 th .	. IN Vol.	•
*BALLINGER,		wife of Andrew H.	15 Oct.1876	79yr.4mo.20days
BARNES,	ALICE A.		1861 – 1919	
	JAMES W.	son of(H) C.& L.	7 April 1877	8yrs.10mo.24day
	LEWIS F.		1859 - 1916	
	MARY E.	dau. Of H.C.& L.	16 Feb.1864	17yr.11mo.22 days
BECK	NANCY J.		1848 1907	
BIRD	HARRY	son of R.W.& J.A.	12 Jan. 1888	
BONE	*ELIZA	wife of Andrew H.	15 Oct.1876	79yr.4mo.20days
	EPHRAIM		(10) Oct.1868	64yrs.
	J.H.		21 Nov. 1851 –	
	M.E.	wife of J.H.,dau.of W.O.&A.M. C	orey 23 June 185	6 – 10 Oct.1923
	MARY JANE	dau of E.E.		
BOXELL	ELIZABETH	wife of R.B.	8 April 1861	29yr.9mo.7days
*BRADBURY	JAMES H.		17 Nov.1861	25уг.4то.
BREWER	GEORGE	son of R.E.	10 Aug.1872	6mo.21days
	JOHN		25 Feb.1819 – 14	
	MARY	dau. Of R.E.	22 Aug.1872	7mo.5days
	SARAH E.	(no data)		
BROWER	*ELIZABETH	wife of Wm.	1 May 1873	70yr.10mo.23days
*H	ANNAH	wife of Wm.	1 Sept.1885	40yr.8mo.18days
JA	MES S. son of .	J.W.	24 Apr.1864	1month 27 days
Ket	urah wife of	J.W.	11 Dec.1868	26yr.8mo.8days
Wi	liam son of]	Noah & Lydia A.	b.14 June 1836	
Wil	liam		24 Dec.1806 - 1	0 Apr.1894 87y.3m.25d
*W	ILLIAM		19 Jul.1869	77yr.16days
BURK, JO	HN A. Co.B.	153 IN INF		
FR	ANK W.		1868 - 1934	
CAMPBELL, C	ATHERINE	wife of David	12 Aug.1872	66yr.10mo.26days
D	AVID		14 April 1849	48yr.23days
JA	AMES		17 July 1884	50yr.9mo.29days
	LEAH L. dau of	Thomas & Nancy	10 Feb.1871	10yr.7mo.25days
*	MARGARET		16 April 1866	27yr.12days
N	IARY		9 July 1863	27yr.1mo.10days
R	ACHEL L.	wife of J.F.		
*F	PERRY C.	son of J.A. & M.	7 Aug.1863	7yr.7mo.4days
CARSON, JO	OSEPH		7 Jan.1855	32yr.1mo.20days
	J.(DAR has, Sarah	J.w/o T.J.)	22 Nov.1885	32yr.8mo.2days
	LIZABETH	dau of Noah & Lydia	24 Apr.1838 - 2	
	ELIZABETH	wife of Wm.	30 Mar.1888	79yr.29days
	JANE	wife of Joseph	9 Sept 1871	66yr.3mo.4days
	NF	son of J.F.& M.	6 Oct. 1869	• •
	AMES		18 Feb.1831 – 1	9 Jan.1913

JOHN T. 7 August 1843 JOSEPH 2 Nov. 1874 70yr.9mo.1day *LYDIA ANN wife of Noah 29 Aug.1870 62yr.3mo.6days LUCINDA dau.of Noah .& Lydia.A. 9 Jul.1841 - 15 May 1842 4yrs.10mo. LYDIA ANN dau of N. & L.A. 22 Dec.1851 - 6 Oct.1854 b.15 March 1835 MARGARET dau of Noah & Lydia A. MARGARET wife of Thomas 12 Sept.1854 88vr.3mo.16days NATHANIEL son of J.S. 2 April 1850 3yr.3mo.2days ROBERT (L) (son of N. & L.A.) 26 Dec.1846 – 2 Aug.1849 (3yr.7m.10d.) wife of Joseph 15 Oct.1849 39yr.2mo. SARAH 20yr.10mo.10days STODGER son of J.& S. 17Feb.1850 SUSANNA dau of J.& S. 18 Aug.1850 lyr.10mo.28days THOMAS b. at Brownsville, Penn. 2 May 1789 - 17 Aug.1848 WILLIAM son of Noah & Lydia A. b.14 June 1836 WILLIAM 14 Dec.1806 - 10 Apr.1894 87yr.3mo.25d. COCHRAN, EFFIE ALLICE JONAS ELMER CONNER, MARY A. 1832 - 1881*ELLA M. dau of F.O. & M.A. 27 Jan. 1865 5yr.9m.25days *Lewis son of F.O. & M.A. 9 Nov. 1864 1y.10m.9days dau of F. & M.A. 9 Dec.1876 lyr.27 days * LILLIE L. *NELLIE B. 9 May 1882 10mo. 29days 5 May 1887 - 16 Aug.1912 CONWELL, BERT CATHERINE A. dau of J.A. & Harriett 17 Nov.1857 8yr.9mo.4days. 1841 - 1904 J.D. 5 May 1879 in the 67th yr.of his age JAMES A. 9mo.20days 2 Mar. 1845 JEREMIAH son of J.A.& H. dau.of J.A. & H. 29 Apr.1854 19yr.4mo.27days MARY E. MISSORIE wife of J.D. 1845 - 1910 PERRY D. son of J.A.& H.D. 31 Aug.1869 1884 - 1909 VERN E. 68years 12 May 1882 *HARRIETT wife of James 21yr.10mo.21days COREY **ANN MARIE** 1 April 1860 *LIZZIE dau of S. & M. 27 Nov. 1861 10yr.8mo.12days *MARGARET L. wife of Wilson Hudson 3 Oct.1907 69yr.2mo.25days *MARY J. wife of Joseph D. 23 Mar. 1833 - 7 Sept. 1907 28 Feb.1872 2yr.2mo.27days dau of C.P. & P.J. Corey *MYRA 17 Jan. 1831 – 23 Jul. 1852 wife of Joseph CHARLOTTE C. 23 Apri.1867 - 5 Aug. 1930 EMMA R. 23 Mar.1833 - 7 Sept.1907 JANE A. wife of Joseph 20 Oct.1858 - 6 July 1940 JOHN B. 23 Mar.1827 - 7 Jul 1906 JOSEPH 1862 - 1926 JUDGE S. LAVANNER 7 July 1879 2mo. 25days dau. Of S. & M. ***RILLIE** 19 Nov.1880 78yr.11mo.21days ***STEVEN** 17vr.3mo.9days day.of J.D.&J.A. 5 Aug.1877 MANERVA F. 64yr.1mo.17days wife of S. 24 Nov.1872 MARY

CLARENCE

son of J.W.& M.L.

8 Mar. 1886 – 3 July 1886

	ERY son of L.& M.E.	3 May 1876	1 day
	Wilson Hudson	24 Jan. 1921	84yr.6mo.14days
COSSIBOON CROSSON	MAGGIE WELCH JOHN	1870 - 1895	
	MARY R. dau of J.& F.C.	25 July 1871	15 years 3 days
DAVIS	ELVA ELDORA dau of J.W. & E.	14 July 1880	10months 24days
DRAPER	FLORENCE E. dau of S.& M.P.	5 June 1863	lyr.3mo.3days
	JOSEPH	1853 - 1937	•.
	LILLIE L.	9 Dec.1876	1 month 27 days
	THEODORE E.	1859 - 1931	
DUCKWALL	ELIZA J. wife of Joseph F.	11Nov.1840 – 6	Sept. 1909
	JOHN	28 June 1878	86yr.2mo.2days
	JOSEPH F.	28 May 1834 – 2	2 June 1919
	NANCY	6 Dec.1859	12years 6 days
	SARAH S. wife of Wm.L.	27 May 1902	82yr.1mo.24days
	WILLIAM L.	14 April 1903	85yr.6mo.22days
	*ELIZABETH wife of JOHN	14 June 1860	65yr.1mo.13days
DUGAN	DELILA wife of John	14 May 1880	69yr.6mo.19days
	JOHN	17 Nov.1892	83yr.6mo.1days
DUNWOODY	ALEXANDER	6 Sept.1814 – 16	
	JANE wife of A.L(Alexander).	15 Jan.1885	65yr.5mo.23days
	*PHOEBE dau of Alexander & Jane	Ç	50yr.11mo.23days
FISHER	GEORGE	6 Jan.1905	88yr.1mo.19days
FORD	KATHERINE COREY	1855 - 1936	04 11
	MARGARET ANN wife of Ephraim	••••	24yr.11mo.12days
FURMAN	T. D.	28 Jul.1879	55yr.7mo.21days
HENDERSON	ABIGAIL COREY wife of E.	2 Aug.1891	45yr.5mo.19days 66yr.7mo.3days
	LEVIN LEWIS JR.	16 Aug.1871 13 May 1858	29yr.2mo.5days
	LEWIS JR. LONDA ROSELLA dau. Of J.R.&C.		lyr.3mo.5days
HERRING	MARTHA wife of J.	28 Sept.1889	54yr.11mo.18days
HUDSON	MARGARET wife of Wilson	3 Oct.1907	69yr.2mo.25days
nobson	WILSON	24 Jan. 1921	84yr.6mo.14days
	(Margaret and Wilson are buried with the C		
	*ELIZABETH wife of Wm. Thorp	23 July 1862	28yr.2mo.19days
JAMES	MARGARET I.	12 Mar.1882	23yr.4mo.18days
	*ANTHOHY W.	28 July 1866	54yr.11days
	*NANCY wife of A.W.	29 May 1879	62yr.10mo.28d.
	*SARAH P. wife of Wm. H.	12 May 1883	34yr.28days
	*WILBUR A. son of W.H. & S.P.	16 Aug.1883	3mo. 4 days
KING	ELIZA K. dau of H.K.&I.	25 Oct.1864 – 7	
	IRENA wife of Hiram	6 July 1870	30ут.4mo.17days
	*JOHTY son of H. & I.	3 April 1869 – 2	
	JOSEPH son of H.K.&I	18 Nov.1862 – 1	-
	JOSHUA son of H.K.& M.K.	6 July 1875 – 25 April 18	
	LILIA M. dau of H.K.& M.K.	25 Feb.1879 - 30 Aug.18	
	RILIA G. dau of H.K.& M.K.	25 Feb.1879 – 10 Dec. 13	
	SAMUEL son of H.K.& M.K.	30 Jan. 1886 – 25 Apr. 18	
LAKIN	MARY M. wife of Wm. H.	10 Dec.1848 – 20 Nov.18	8/8
** ****	WILLIAM H.	1848 – 1932 0 Oct 1846 511m 5-	
*LANDERS	JOHN PHEBE G. wife of Lewis	-	no.28days days
LANDIS		1 July 1865 39y. 21 10 Oct. 1891 – 9 Feb. 18	
	DOLLIE B. MARK W. son of S. & A.P.		no.9days
*LINDSEY LOGAN	MARK W. Son of S. & A.P. MARGARET wife of Samuel		mo.27days
LUGAN	MARGARET E. wife of Robert	1849 – 1938	

1.1

· ·

ŀ

3

	ROBERT		1818 - 1876		
	SAMUEL		23 Nov.1857	75yr. 8m	no.11days
LOSURE	ARPHAXAD D.		27 Apr.1826 - 24		
	*JAMES ILA		7 Oct.1863 - 11 (
	LOUISA	his wife	2 Aug.1829 - 12		
	*MONGIRETTA		3 June 1883		mo.9days
	WILLIAM A.		26 Nov.1850 - 7		
LUDWICK	JOSEPH		15 Sept. 1890	80yrs.	
202	RACHEL		28 Apr.1900		no.10days
LYON	ISAAC M.		3 Feb. 1875		no.28days
DION	*ELIJAH		24 Jan. 1		61yrs.25days
	*HANNAH	wife of E.	23 Oct.1864	53yrs.3m	
	RICHARD	whe of E.	13 Oct.1874		no. 27days
	(DAR. Stone ero	ded U	31 July 1862	23yrs.4d	
MANN	T. B.	Co.H.57 th Ind. Inf.	1835 – 1889	25y15.4u	lays)
				2	- J2 days
*McROBERTS	OLLA LEE	dau of Wm. & Mary	24 Dec. 1895	2yrs.6mc	
MERRELL	DELPHIA LERO	DY Pvt. Med. Dept.		7 Sept. 1	925
	JOHN R.		1861 - 1913		
MUEDO	SARAH E.		1873 – 1949	20	a Citaria
MYERS	ELSIE	wife of M.S.	6 July 1884	38yr.8m	0.00ays
	INF.	Son of M.S.&E.	1 Dec 1962/72	2	16 Janua
DATION	WILLIAM	son of J.K.&M.H.	1 Dec.1863/73	3yr.1mo	
PAXTON	LUCINDA	dau. Of J. & M.	9 Sept. 1852	10mo.15	
	MARTHA E.	wife of J. R.	4 Apr. 1885	-	no.29days
	MARY	wife of Jonas	26 May 1889		no.17days
	MARY	wife of Joshua S.	2 Aug. 1891	74yr. 4m	no.
*PILKINGTON	BRIDGET	dau of G. & E.	18 Sept.1863	13yr.2m	o.1dav
	ELIZABETH	wife of G.	18 June 1892		mo.15days
	GEORGE		21 Oct. 1879	67years	
	JAMES		24 Nov.1863	8yr.3mo	6davs
	MICHAEL	son of G.& E.	22 Sept.1863	1yr.4mo	
*POWELL	ELIZABETH	wife of R.P.	8 Jan. 1861	26yr.8m	
RECKARD	MAGDALENA		9 Mar. 1866		no.8days
RICE	CLARENCE		> mai 1000	/0j11 11	
NUCL	CLAYTON				
	GEORGE				
ROUSH	ANDREW K.	son of MC & S.	2 Jan. 1850	2vr 10m	o.23days
ROOSH	MARY	dau. Of MC. & S.	8 Mar. 1840	7mo. 13	
	*MICHAEL	uau. 01 MC. & 3.	1 April 1871	69yr.7m	
SAUDA			30 Jan. 1890		mo.7days
SAUM	JOSEPH	wife of S.			io.13days
*CEVDOLD	*HANNAH		15 Oct.1891	lyr.8mo	
*SEYBOLD		Y son of D.R. & A.C.	7 Aug.1895		
SHANEHULSER			27 Aug.1893	•	0.26days
	*MARY MARG	-	12 Oct.1		67yr.17days
SHARP	DINNAH	wife of Milton H.	(DAR 16 April 1		28yr.11mo.16d.)
	JETHRO C.		27 Dec.1854		o.10days
	*STOGDALE		18 May 1856	74yr.3m	o.24days
SINCLAIR/E	ELIAS		11 Nov.1876	40ут.1m	o.2days
SINCLAIR/E	ELIAS O.	son of A.& R.A.	6 Mar.1869	-	-
SLIFER	BENJAMIN A.	son of Jacob & Catherine		2mo.19d	days
	*CATHERINE	wife of J.L.	28 July 1914		mo.6days
	JACOB L.		22 July 1900		o.20days
	MACCIE /MAR	GIE J. dau.of J.& C.	22 Oct.)		19yr.9mo.1 days
	WILLIAM HEN		1858 - 1917		
	·· instantis birt & side V				
				•	

•••

. . .

;

STAMBRONER	DETRICH *SUSANNA		6 SEPT 1877 31 Dec.1891	3yr.5mo.(DAR,79y.10m.6d.) 98yr.1mo.22days
(DAR has STAN	FONER for the a	bove sur name)		
*SUTTON	ALBERT		24 Oct.1860 - 15	Jan. 1875
001101	BENJAMIN W.		17 April 1827 – 1	
	NANCY J. wife	of Benjamin	27 Dec.1834 – 1	
	Nancy J.	or Denjanni	4 Feb. 1871	39yr.10mo.5days
	STEPHEN E.		10 Dec. 1873 - 23	
		f John F. & Rose E.	4 Aug.1875	2yr.3mo.22days
SWAN	EUGENE	I John I. & Rose E.	1865 – 1896	291.5mo.22du95
SWAIN	JOHN F.		1830 - 1894	
	ROSA		1841 - 1911	
SWINCHER	FLORA E.		1868 - 1918	
SWINCHER			1911 – 1922	
TEDDELI	RALPH	son of W.& E.		13yr.10mo.1day
TERRELL	JOSEPH N.		17 Sept. 1868	
THORP		UDSON wife of Wm.	29 Jul.1862	28yr.2mo.19days
*WALTERS	CATHERINE	wife of Joshua	9 Jan. 1906	81yrs.6mo.25days
WARE	SARAH E.	wife of J.W.	21 Dec.1872	25yr.10mo.13days
*WEARLY	CATHERINE	wife of J.T.	28 May 1873	28yr.10mo.13days
WELCH	ANDREW		1835 – 1874	0 0
WHINERY	LEANDER	son of M.&J.	26 Aug.1853	2ут. 3mo.
	LYDIA	wife of Joseph	2 /24 Mar.1848	•
	JASPER	son of M.J.	9 Dec. 1852	6yr.5mo.
	MILLS		30 Dec. 1871	53yr.4mo.4days
WHITAKER	MARY J.	wife of Wm.	15 Jan.1847 – 17	
	WILLIAM	Co.K. 179 th Oh. Vol.Inf.	10 June 1840 – 7	
WICKHAM	BENJAMIN		10 Sept.1890	68yr.5mo.16days
	ELIZABETH	wife of Benjamin	7 May 1883	64yr.4mo.10days
WILLIAMSON	AARON		24 Oct.1847 – 2	9 May 1877
	BENJAMIN		1856 - 1937	
	MARGARET K	AY	1854 - 1941	
WILSON	ALFRED C		30 Nov. 1885	33yr.1mo.10days
	ALFRED		30 Oct. 1884	68ут.27days.
	ANN E.	wife of Alfred	16 May 1898	73yr.8mo.15 days
•		(DAR I	nas 1899, 78yrs.6n	no.)
	SARAH C.		5 June 1845 – 15	5 Sept.1912
	SWAN A.		14 Nov. 1848 –	6 Jan. 1933
WRAY	MARY D.	dau. Of E.& S.	30 Nov. 1876	(2yr.1mo.6days)
YOUNG	SAMUEL		12 March 1886	67yr.2mo.11days
ZUCK	ELIZABETH	wife of Hezekiah	24 Dec.1812 – 1	
	HIRAM		1839 - 1925	
	AMANDA M.		1849 - 1897	
	*IDA P.	dau of H.& M.	20 Oct.1875	3yr.11mo.27days
		JANE dau of H. & E.	30 Aug.1860	6yr.7mo.27days
	*Mary A.	wife of H.	26 July 1879	40yr.10mo.5days
	may n.		,,	

THE FOLLOWING IS A LIST OF STONES THAT COULD NOT BE COMPLETELY READ

ELIZA J.	LIMIC	J.H.	ST. C.	F. E. D.
M. C.	DANIEL son	of R. & M.J.	J.W.	REBECCA
INF. Son of B. & D.	1 AUG.1853	FAITHFUL	wife of	ANDERSON

ARAMAN CONTROPONING AND A CORNER

